# Title 40 CFR Part 191 Compliance Certification Application for the Waste Isolation Pilot Plant

**Appendix CLI** 





### **United States Department of Energy Waste Isolation Pilot Plant**

Carlsbad Area Office Carlsbad, New Mexico

### **Long-Term Climate Variability** at the Waste Isolation Pilot Plant

### CONTRACTOR REPORT

SAND91-7055 Unlimited Release UC-721

## Long-Term Climate Variability at the Waste Isolation Pilot Plant, Southeastern New Mexico, USA

Peter N. Swift Tech Reps, Inc. 5000 Marble Avenue NE Albuquerque, NM 87110

Prepared by Sandia National Laboratories Albuquerque, New Mexico 87185 and Livermore, California 94550 for the United States Department of Energy under Contract DE-AC04-76DP00789

Printed November 1992

Issued by Sandia National Laboratories, operated for the United States Department of Energy by Sandia Corporation.

NOTICE: This report was prepared as an account of work sponsored by an agency of the United States Government. Neither the United States Government nor any agency thereof, nor any of their employees, nor any of their contractors, subcontractors, or their employees, makes any warranty, express or implied, or assumes any legal liability or responsibility for the accuracy, completeness, or usefulness of any information, apparatus, product, or process disclosed, or represents that its use would not infringe privately owned rights. Reference herein to any specific commercial product, process, or service by trade name, trademark, manufacturer, or otherwise, does not necessarily constitute or imply its endorsement, recommendation, or favoring by the United States Government, any agency thereof or any of their contractors or subcontractors. The views and opinions expressed herein do not necessarily state or reflect those of the United States Government, any agency thereof or any of their contractors.

Printed in the United States of America. This report has been reproduced directly from the best available copy.

Available to DOE and DOE contractors from Office of Scientific and Technical Information PO Box 62 Oak Ridge, TN 37831 Prices available from (615) 576-8401, FTS 626-8401

Available to the public from
National Technical Information Service
US Department of Commerce
5285 Port Royal Rd
Springfield, VA 22161

NTIS price codes Printed copy: A04 Microfiche copy: A01

### Long-Term Climate Variability at the Waste Isolation Pilot Plant, Southeastern New Mexico, USA\*

Peter N. Swift
Tech Reps, Inc.
5000 Marble Avenue NE
Albuquerque, NM 87110, USA

### **ABSTRACT**

The United States Department of Energy is developing the Waste Isolation Pilot Plant (WIPP) in southeastern New Mexico for the disposal of transuranic wastes generated by defense programs. Because changes in climate during the next 10,000 years (10 ka) may affect performance of the repository, an understanding of long-term climate variability is essential for evaluating regulatory compliance.

Fluctuations in global climate corresponding to glaciation and deglaciation of the northern hemisphere have been regular in both frequency and amplitude for at least 780 ka. Coolest and wettest conditions in the past have occurred at the WIPP during glacial maxima, when the North American ice sheet reached its southern limit roughly 1200 km north of the WIPP and deflected the jet stream southward. Average precipitation in southeastern New Mexico during the last glacial maximum 22 to 18 ka before present (BP) was approximately twice that of the present. Driest conditions (precipitation approximately 90% of present) occurred 6.5 to 4.5 ka BP, after the ice sheet had retreated to its present location. Wet periods of unknown duration have occurred since the retreat of the ice sheet, but none have exceeded glacial conditions. Global climate models suggest that anthropogenic climate changes (i.e., warming caused by an increased greenhouse effect) will not result in an increase in precipitation at the WIPP. The climate of the last glacial maximum is therefore suitable for use as a cooler and wetter limit for variability during the next 10 ka.

<sup>\*</sup>Also published in Environmental Management, Vol. 17, No. 1, p. 83-97 (1993)

### **ACKNOWLEDGMENTS**

This work was performed for the WIPP Performance Assessment Department (6342) of Sandia National Laboratories and the United States Department of Energy under contracts 27-3504 and DE-AC04-76DP00789. Portions of the material presented here have also been reported by Bertram-Howery and others (1990) and Swift (1991).

The author thanks R. Y. Anderson, S. H. Conrad, R. V. Guzowski, G. R. Heath, R. L. Jones, G. J. Kukla, M. G. Marietta, W. D. McCoy, C. L. Northrop-Salazar, T. R. Van Devender, and W. D. Weart for reviews of this work at various stages. Comments from these reviewers greatly improved the organization and content of the manuscript; however, the author accepts full responsibility for the interpretations and conclusions presented here. The author also thanks D. A. Marchand and the illustration department at Tech Reps, Inc., Albuquerque, NM, for assistance with the figures.

### **CONTENTS**

1.	INTRODUCTION	1
2.	MODERN CLIMATE AT THE WIPP	1
3.	CLIMATIC CHANGE	3
4.	VARIABILITY IN GLOBAL CLIMATE OVER THE LAST 2.5 MILLION YEARS	5
5.	STABILITY OF GLACIAL CYCLES	9
6.	PLEISTOCENE AND HOLOCENE CLIMATES OF SOUTHEASTERN NEW MEXICO	11
7.	CLIMATIC IMPLICATIONS OF DATA FROM WIPP GORUNDWATER SAMPLES	19
8.	DISCUSSION AND CONCLUSIONS	20
9.	LITERATURE CITED	24
	Eigungo	
	Figures	
1.	Location of the WIPP	2
2.	Climatograph showing 30 yr	4
3.	Foraminiferal	7
4.	Atmospheric CO <sub>2</sub>	8
5.	Spectral analysis	10
6.	Location map	12
7.	Late Pleistocene	14
8.	Distribution	16
9.	Estimated mean annual	23

### 1. Introduction

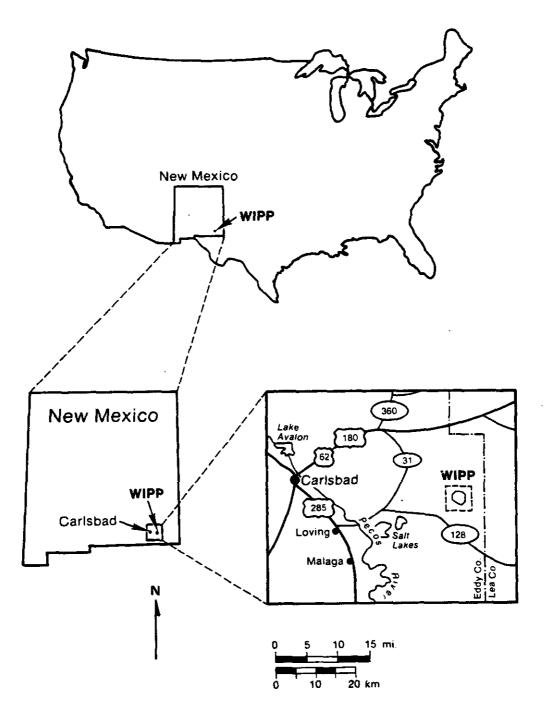
The Waste Isolation Pilot Plant (WIPP), located 42 km east of Carlsbad, New Mexico (Figure 1), is being evaluated by the United States Department of Energy (DOE) for disposal of transuranic wastes generated since 1970 by defense programs. The repository is excavated approximately 655 m below the ground surface in bedded halite of the Late Permian Salado Formation, deposited approximately 255 million years before the present (255 Ma BP).

Before the WIPP can be used for long-term disposal of transuranic waste, the DOE must demonstrate compliance with the United States Environmental Protection Agency's (EPA) Environmental Standards for the Management and Disposal of Spent Nuclear Fuel, High-Level and Transuranic Waste (40 CFR 191) (U.S. EPA, 1985), hereafter referred to as the standard. Although the standard was vacated by a Federal Court of Appeals in 1987 and is undergoing revision, by agreement with the State of New Mexico, the DOE is continuing to evaluate repository performance with respect to the regulation as first promulgated until a new version is available (U.S. DOE and the State of New Mexico, 1981, as modified in 1984 and 1987).

The standard requires that the DOE consider "all significant processes and events that may affect the disposal system" during the 10,000 years (10 ka) following decommissioning. The performance assessment being conducted for the DOE by Sandia National Laboratories is therefore examining, among other things, the likelihood and consequences of long-term changes in climate. Climatic changes have the potential to affect repository performance directly, by altering groundwater recharge and flow in the region, and indirectly, by changing human land-use patterns in the region. Increases in precipitation are of primary concern because they may result in increased groundwater flow and, in the event of a breach of the repository, increased transport of radionuclides to the accessible environment.

### 2. Modern Climate at the WIPP

At present, the climate at the WIPP is arid to semiarid. Mean annual precipitation at the WIPP has been estimated to be between 28 and 34 cm/yr (Hunter, 1985). At Carlsbad, 100 m lower than the WIPP, 53-yr (1931-1983) annual means for precipitation and temperature are 32 cm/yr and 17.1°C (University of New Mexico, 1989). Short-term variation about the annual means can be considerable, and historic weather data cannot be used to predict long-term climatic shifts. For example, the 105-yr (1878 to 1982) precipitation record from Roswell, 135 km northwest of the WIPP and 60 m



TRI-6342-223-1

Figure 1. Location of the WIPP (after Bertram-Howery and Hunter, 1989).

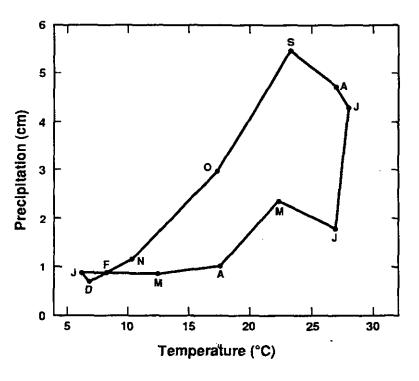
higher, shows an annual mean of 27 cm/yr with a high of 84 cm/yr and a low of 11 cm/yr (Hunter, 1985).

The climate of southeastern New Mexico is monsoonal: most of the precipitation falls in late summer, when solar warming of the continent creates an atmospheric pressure gradient that draws moist air inland from the The coincidence of precipitation and Gulf of Mexico (Cole, 1975). temperature maxima is typical of a monsoonal climate (Figure 2). Much of the rain falls during localized and often intense summer thunderstorms, and winters are cool and generally dry. Both temperature and precipitation are dependent on elevation, and local climates vary with topography. elevations throughout the region, including the vicinity of the WIPP, potential evaporation greatly exceeds precipitation. Freshwater pan evaporation in the region is estimated to exceed 274 cm/yr (Hunter, 1985). Surface runoff and infiltration of rainwater into the subsurface are limited. Hunter (1985) concluded from a literature review that within the vicinity of the WIPP an average of 96 percent of precipitation is lost to evapotranspiration. Evapotranspiration values may be significantly higher or lower locally.

### 3. Climatic Change

Presently available long-term climate models are incapable of resolution on the spatial scales required (e.g., Hansen and others, 1988; Mitchell, 1989; Houghton and others, 1990), and it is not realistic to predict the climate of southeastern New Mexico for the next 10 ka. Instead, this report reviews evidence of past climatic changes in the region, and establishes limits on future precipitation based on known and modeled past extremes. Much of the available paleoclimatic data only record long-term average levels of precipitation, and these limits do not reflect the high variability apparent in the modern short-term data. The precipitation record presented here primarily reflects gradual shifts in long-term mean values.

A fundamental assumption, analogous to that made by Spaulding (1985) in a study of climatic variability at the Nevada Test Site, is that climatic extremes of the next 10 ka will not exceed those associated with glaciations and deglaciations that have recurred repeatedly in the northern hemisphere since the late Pliocene (2.5 Ma BP). The possibility that human-induced changes in the composition of the earth's atmosphere may influence future climates complicates projections of this cyclic pattern into the future, but, as presently modeled (e.g., Mitchell, 1989; Houghton and others, 1990), such changes do not appear likely to have a negative effect on the performance of the WIPP. The highest past precipitation levels in southeastern New Mexico,



TRI-6342-588-0

Figure 2. Climatograph showing 30-yr (1951-1980) monthly precipitation and temperature means recorded at the Carlsbad, New Mexico airport, approximately 45 km west of the WIPP and 50 m lower (data from NOAA, 1989).



up to twice those of the present, occurred during full-glacial conditions associated with global cooling (e.g., Van Devender and others, 1987; other sources cited below). Presently available greenhouse models, however, predict average equilibrium global warming of 1.8 to 5.2°C for carbon dioxide concentrations twice present levels (Mitchell, 1989; Houghton and other, 1990), a condition that could delay the start of renewed glaciation. Published model predictions of precipitation trends accompanying greenhouse warming are less consistent and less reliable than temperature predictions, but none suggest significantly higher levels of precipitation in southern New Mexico than those of the present (Washington and Meehl, 1984; Wilson and Mitchell, 1987; Schlesinger and Mitchell, 1987; Houghton and others, 1990). Because long-term increases in recharge are improbable without increases in precipitation, the highest-risk climatic change that will be considered here is, therefore, a return to the glacial extremes of the past.

Data that can be used to interpret paleoclimates in southeastern New Mexico and the surrounding region come from a variety of sources, and indicate an alternation of arid and subarid to subhumid climates throughout the Pleistocene. Prior to 18 ka BP, radiometric dates are relatively scarce, and the record is incomplete. From 18 ka BP to the present, however, the climatic record is relatively complete and temporally well constrained by radiocarbon dates. This report cites extensive floral, faunal, and lacustrine data from the region that permit reconstructions of precipitation and temperature during the late Pleistocene and Holocene. These data span the transition from the last full-glacial maximum to the present interglacial period, and, given the global consistency of glacial fluctuations as described below, they can be taken to be broadly representative of extremes for the entire Pleistocene.

### 4. Variability in Global Climate Over the Last 2.5 Million Years

Core samples of datable marine sediments provide a continuous record that reveals as many as 50 glaciation/deglaciation events in the last 2.5 Ma. Specifically, correlations have been made between major glacial events and variables such as the ratio of  $^{18}0/^{16}0$  measured in the remains of calcareous foraminifera and past sea-surface temperatures determined from planktonic assemblages (Ruddiman and Wright, 1987). In addition, glacial cycles have been observed in the past composition of the earth's atmosphere preserved in polar glacial ice (Langway and others, 1985; Jouzel and others, 1987; Barnola and others, 1987) and in a  $^{18}0/^{16}0$  record from calcite vein fillings in Nevada (Winograd and others, 1988).



Oxygen isotope ratios from oceanic foraminifera provide the most direct evidence, because they reflect past volumes of glacial ice (Imbrie and others, 1984). Evaporation fractionates 180 and 160 isotopes in water, producing a vapor relatively enriched in 160 and residual seawater relatively enriched in 180. Glacial ice sheets store large volumes of 160-enriched meteoric water, thereby preventing the remixing of the two isotope fractions and significantly altering  $\delta^{18}$ 0 values in the world's oceans.\* Foraminifera preserve samples of past  $\delta^{18}$ 0 values when they extract oxygen from seawater and incorporate it into calcareous body parts. Abundant fossil remains permit the construction of detailed records such as that shown in Figure 3, covering the last 780 ka. High positive values of  $\delta^{18}$ 0 reflect glacial maxima, and negative values reflect warm interglacial periods. Because the largest volumes of glacial ice were incorporated in the North American sheet,  $\delta^{18}$ O fluctuations can be interpreted directly as a first order record of North American glaciation and deglaciation (Mix, 1987; Ruddiman and Wright, Because the correlation is quantitative, the isotopic record indicates that the most recent glacial event was as severe as any within the last 780 ka. It also indicates that the present value is at or near that of a glacial minimum.

Sea-surface temperature records, although not as closely tied to glacial events, show the same alternating pattern. Temperatures at the surface of northern hemisphere oceans, as determined from the fossil assemblages of planktonic foraminiferal species, were measurably colder during glaciation and warmer during interglacial periods (Ruddiman, 1987).

Samples from the ice sheets of Greenland and Antarctica and calcite vein fillings in Nevada provide independent confirmation of the oceanic data (Langway and others, 1985; Jouzel and others, 1987; Barnola and others, 1987; Winograd and others, 1988). Glacial ice preserves  $\delta^{18}$ O and  $\delta$ D values of the precipitation that formed the ice, and, because fractionation of the isotopes is temperature dependent, fluctuations can be interpreted quantitatively as changes in local mean temperature. Bubbles of air trapped within the ice can also be sampled to give a measure of past CO<sub>2</sub> concentrations in the atmosphere, which, because of the importance of CO<sub>2</sub> in the earth's greenhouse effect, correlate well with the isotopic temperature record. Figure 4 shows

\* By convention, 
$$^{180/160}$$
 ratios are reported as: 
$$\delta^{180} = 1000 \text{ X}$$
 
$$\frac{(^{180/160} \text{sample} - ^{180/160} \text{reference})}{^{180/160}}$$

 $^{180/160}$ reference

Deuterium/hydrogen ratios (D/H) are similarly reported as  $\delta D$  values.



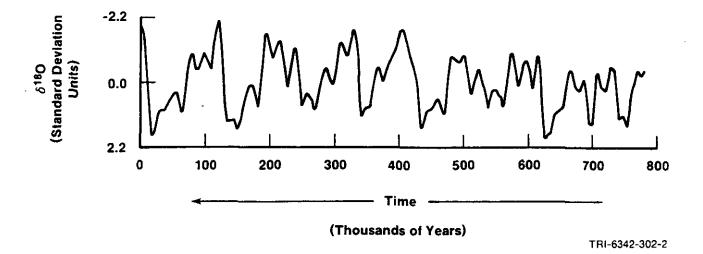


Figure 3. Foraminiferal  $\delta^{180}$  record of the last 780,000 years. Curve reflects  $\delta^{180}$  variations from five deep-sea core samples. Data have been normalized, stacked, and smoothed with a nine-point Gaussian filter (Imbrie, and others, 1984).

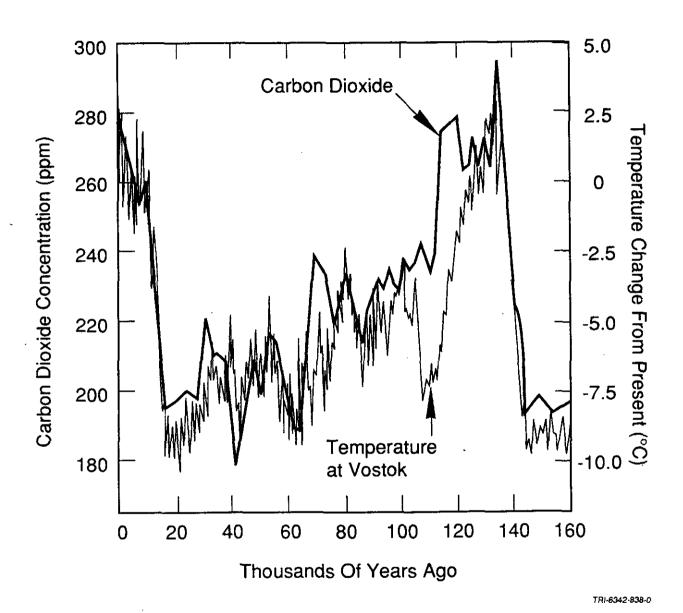


Figure 4. Atmospheric CO<sub>2</sub> concentration and δD temperature record from the Vostok, Antartica, ice core for the last 160 ka (modified from Schneider, 1990; after Barnola and others, 1987).

the 160-ka record of  $CO_2$  concentration and temperature as determined from the D/H ratio at Vostok in East Antarctica. With some minor discrepancies, the two curves reveal the same basic glacial chronology visible in the last 160 ka of the oceanic  $\delta^{180}$  record shown in Figure 3. The  $\delta^{180}$  record from 50 ka to 310 ka BP from calcite vein fillings in Devils Hole, Nevada, reflects changes in local surface temperature as well as other, less well quantified, factors, including groundwater travel time. This record also shows a chronology similar to that of Figure 3, although peaks in the calcite curve are shifted toward increasingly older times earlier in the record relative to the oceanic curve. The reason for this phase shift, which reaches 28 ka at 272 ka BP, is not known (Winograd and others, 1988).

### 5. Stability of Glacial Cycles

The causes of glaciation and deglaciation are complex and not fully understood (Ruddiman and Wright, 1987), but the strong periodicity of the isotopic record indicates that climatic alternations have been systematic in Spectral analysis of the foraminiferal  $\delta^{18}$ 0 curve for the last 780 ka shows that within that time the primary control on the periodicity of glacial events has been variation in global insolation caused by irregularities in the earth's orbit (Figure 5). Observed periods of 19, 23, 41, and 100 ka in the oceanic  $\delta^{18}$ 0 curve correspond to calculated periods of northern hemisphere summer insolation minima of 19 and 23 ka related to the precession of the earth's axis, 41 ka related to the tilt of earth's axis, and 94, 125, and 413 ka related to the eccentricity of the earth's orbit (Milankovitch, 1941; Hays and others, 1976; Imbrie and others, 1984; Imbrie, 1985). Calculations based on astronomical observations indicate that orbital parameters have not changed significantly in the last 5 Ma (Berger, 1984), and geological evidence suggests they may have been stable for as long as 300 Ma (Anderson, 1984; Heckel, 1986).

Longer-term global climatic changes, such as the beginning of the present pattern of glaciation and deglaciation 2.5 Ma BP, have been attributed to changes in the configuration of the earth's continents, which in turn controls both the potential distribution of ice sheets and global circulation patterns (e.g., Crowell and Frakes, 1970; Caputo and Crowell, 1985; Crowley and others, 1986; Hyde and others, 1990). Continental masses move at plate-tectonic rates of centimeters per year, several orders of magnitude too low to affect glacial processes within the next 10 ka. Vertical uplift or subsidence of large continental regions may also affect global climate by changing circulation patterns (e.g., Ruddiman and Kutzbach, 1989), but, again, maximum uplift rates are at least an order of magnitude too low to change present circulation patterns within the next 10 ka.

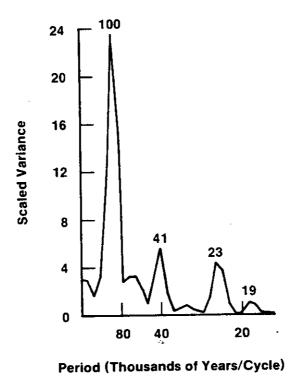
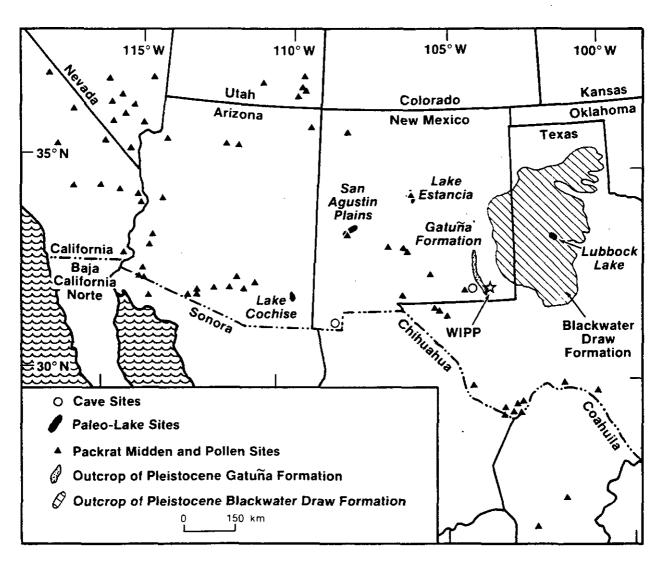


Figure 5. Spectral analysis of the foraminiferal  $\delta^{18}$ 0 record presented in Figure 3, showing periodicity of glaciation and deglaciation (after Imbrie, 1985).

The long-term pattern of the cycles of glaciation and deglaciation provides the basis for concluding that climatic extremes of the next 10 ka will remain within past limits. The relative amplitudes of past glacial cycles (Figure 3) imply that future glaciations will be no more severe than the last one. The periodicity of the pattern indicates that although glacial minima such as that of the present are relatively brief, glacial advances are, in general, slow and the next full maximum will not occur for many tens Predictions about the precise timing of future of thousands of years. glacial events are not straightforward, however. Higher resolution records, such as those available from polar ice cores, show that some glacial advances can occur relatively rapidly. Modeling of glacial processes is complicated by uncertainties about feedback processes involved in the growth of ice sheets, but extrapolation of the isotopic curve of Figure 3 using a relatively simple model for nonlinear climate response to insolation change suggests that, in the absence of anthropogenic effects, the next full glacial maximum could occur in approximately 60 ka (Imbrie and Imbrie, 1980). observations, combined with the climatic data discussed below, justify the choice of the late Pleistocene full-glacial climate as a conservative upper limit for precipitation during the next 10 ka.

### 6. Pleistocene and Holocene Climates of Southeastern New Mexico

Early and middle Pleistocene paleoclimatic data for southeastern New Mexico and the surrounding region are incomplete, and permit neither continuous reconstructions of paleoclimates nor direct correlations between climate and glaciation prior to the last glacial maximum 22 to 18 ka BP. Stratigraphic and pedologic data from several locations (Figure 6), however, indicate that cyclical alternation of wetter and drier climates in southeastern New Mexico had begun by the early Pleistocene. Fluvial gravels in the Gatuña Formation exposed in the Pecos River Valley of eastern New Mexico suggest relatively wetter conditions 1.4 Ma BP and again 600 ka BP The Mescalero caliche, exposed locally over much of (Bachman, 1987). southeastern New Mexico, has been interpreted as indicating relatively drier conditions 510 ka BP (Lambert and Carter, 1987), and loosely dated spring deposits in Nash Draw west of the WIPP imply wetter conditions again later in the Pleistocene (Bachman, 1981, 1987). The Blackwater Draw Formation of the southern High Plains of eastern New Mexico and western Texas, timecorrelative to both the Gatuña Formation and the Mescalero caliche, contains alternating soil and eolian sand horizons that show at least six climatic cycles beginning more than 1.4 Ma BP and continuing to the present (Holliday, The duration, frequency, and total number of Pleistocene climatic cycles in southeastern New Mexico have not been established.



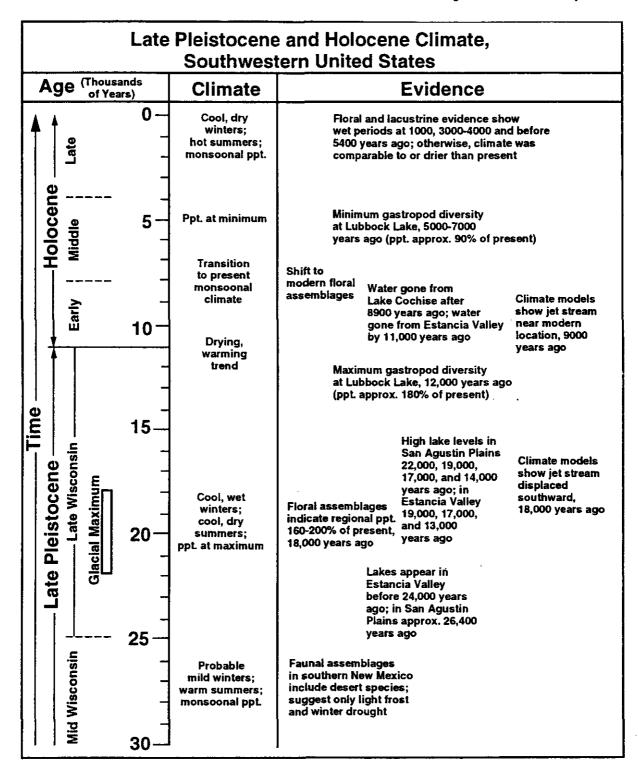
TRI-6342-301-1

Figure 6. Location map for paleoclimate data. Data from Bachman (1981); Markgraf and others (1983); Harris (1987); Pierce (1987); Van Devender and others (1987); Waters (1989); Bachhuber (1989); Holliday (1989a); Van Devender (1990); Allen (1991); Phillips and others (1992).

Data used to construct the more detailed climatic record for the latest Pleistocene and Holocene come from multiple lines of evidence dated primarily using carbon-14 techniques. Packrat middens examined at sites throughout the southwestern United States, including locations in southeastern New Mexico, preserve local plant communities and, in some cases, insect remains (Van Devender, 1980, 1990; Van Devender and others, 1984, 1987; Elias, 1987; Elias and Van Devender, 1990). Pollen assemblages have been analyzed from lacustrine deposits in western New Mexico, western Texas, and other locations in the southwestern United States (Martin and Mehringer, 1965; Markgraf and others, 1984; Bryant and Holloway, 1985; Van Devender and others, 1987). Faunal data come from gastropod assemblages from western Texas (Pierce, 1987), ostracode assemblages from western New Mexico (Markgraf and others, 1984; Forester, 1987; Phillips and others, 1992), and vertebrate remains from caves in southern New Mexico (Harris, 1987, 1988). Stable-isotope data are available from ostracodes in western New Mexico (Phillips and others, 1992) and groundwater samples in northwestern New Mexico (Phillips and others, Paleo-lake level data are available from sites throughout the southwestern United States (Reeves, 1973; Smith and Anderson, 1982; Markgraf and others, 1983, 1984; Benson and Thompson, 1987; Holliday and Allen, 1987; Bachhuber, 1989; Waters, 1989; Wells and others, 1989; Enzel and others, 1989; Benson and others, 1990; Allen, 1991). Figure 6 shows the locations of key sites discussed here and in the references cited.

Because decreases in temperature and increases in precipitation produce similar environmental changes, not all data cited uniquely require the paleoclimatic interpretation presented in this report (Figure 7). For example, lake-level increases can, in theory, result solely from decreased evaporation at lower temperatures. Interpretations drawn individually from each of the data sets are consistent with the overall trends shown in Figure 7, however, and the pattern of change is confirmed by global general circulation climate models (Kutzbach and Guetter, 1986; COHMAP Members, 1988). Furthermore, specific floral and faunal assemblages are sufficiently sensitive to precipitation and temperature effects to distinguish between the two (e.g., Van Devender and others, 1987; Pierce, 1987; Van Devender; 1990). The paleoclimates described here are those that best explain data from all sources.

Prior to the last glacial maximum 22 to 18 ka BP, evidence from mid-Wisconsin faunal assemblages in caves in southern New Mexico, including the presence of extralimital species such as the desert tortoise that are now restricted to warmer climates, suggests warm summers and mild, relatively dry winters (Harris, 1987, 1988). Lacustrine evidence confirms the interpretation that conditions prior to and during the glacial advance that



TRI-6342-300-4

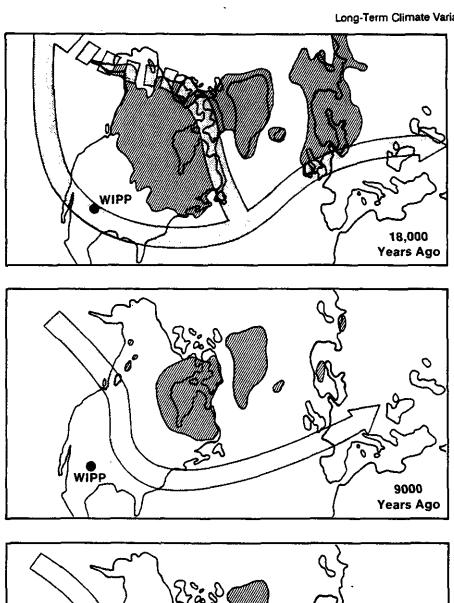
Figure 7. Late Pleistocene and Holocene climate, southwestern United States. Time scale after Van Devender and others (1987). Climate references cited in text.

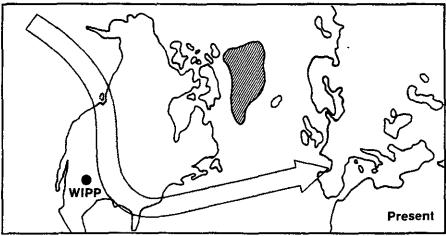
were generally drier than those at the glacial maximum. Permanent water did not appear in what was later to be a major lake in the Estancia Valley in central New Mexico until sometime before 24 ka BP (Bachhuber, 1989). Late-Pleistocene lake levels in the San Agustin Plains in western New Mexico remained low until approximately 26.4 ka BP, and the  $\delta^{180}$  record from ostracode shells suggests that mean annual temperatures at that location did not decrease significantly until approximately 22 ka BP (Phillips and others, 1992).

Ample floral and lacustrine evidence documents cooler and wetter conditions in southeastern New Mexico and the surrounding region during the glacial peak (Van Devender and others, 1987; Pierce, 1987; Bachhuber, 1989; Allen, 1991; Phillips and others, 1992). These changes were not caused by the immediate proximity of glacial ice. None of the Pleistocene continental glaciations advanced farther southwest than northeastern Kansas, and the most recent, late Wisconsin, ice sheet reached its limit in South Dakota, roughly 1200 km from the WIPP (Andrews, 1987). Discontinuous alpine glaciers formed at the highest elevations throughout the Rocky Mountains, but these isolated ice masses were symptoms, rather than causes, of cooler and wetter conditions, and had little influence on regional climate at lower elevations. The closest such glacier to the WIPP was on the northeast face of Sierra Blanca Peak in the Sacramento Mountains, 220 km to the northwest (Richmond, 1962).

Global climate models indicate that the dominant glacial effect in southeastern New Mexico was the disruption and southward displacement of the westerly jet stream by the physical mass of the ice sheet to the north (Figure 8) (Manabe and Broccoli, 1985; Kutzbach and Guetter, 1986; COHMAP members, 1988). At the glacial peak, climate models show that major Pacific storm systems followed the jet stream across New Mexico and the southern Rocky Mountains, and winters were wetter and longer than either at the present or during the previous interglacial period.

Field evidence does not support the suggestion (Galloway, 1970, 1983; Brakenridge, 1978) that higher lake levels and changed faunal and floral assemblages at the glacial maximum could have resulted solely from lowered temperatures. Plant communities indicate that, regionally, the decrease in mean annual temperatures below present values was significantly less than the 7 to 12°C required by cold and dry climate models (Van Devender and others, 1987; Van Devender, 1990). Interpretation of stable-isotope data from groundwater samples from northwestern New Mexico suggest mean annual temperatures were 5 to 7°C colder than at present at that location (Phillips and others, 1986). Isotopic data from ostracode shells in the San Agustin Plains suggest mean annual temperatures there may have been 8.3°C colder than





TRI-6342-315-2

Distribution of northern hemisphere ice sheets and modeled position of jet stream at 18 ka Figure 8. BP, and present (from COHMAP Members, 1988). Ice shown with dark pattern, jet stream shown with arrow (broken where disrupted or weak).

at present at approximately 21 ka BP, but hydrologic modeling of the basin indicates lake levels were controlled by precipitation rather than evaporation throughout the glacial advance and retreat (Phillips and others, 1992). Gastropod assemblages at Lubbock Lake in western Texas suggest mean annual temperatures 5°C below present values (Pierce, 1987). High water levels in playas in western Texas reflect an increase in runoff best explained by substantially higher levels of precipitation (Reeves, 1973).

Floral and faunal evidence taken together indicate that mean annual precipitation throughout the region at the last glacial maximum was 60 to 100 percent more than today (Spaulding and Graumlich, 1986; Pierce, 1987; Van Devender and others, 1987). Floral evidence also suggests that winters may have continued to be relatively mild, perhaps because the glacial mass blocked the southward movement of arctic air. Summers at the glacial maximum were cooler and drier than at present, without a strongly developed monsoon (Van Devender and others, 1987). Piñons, oaks, and junipers grew at lower elevations throughout southern New Mexico (Van Devender and others, 1987; Van Devender, 1990), probably including the vicinity of the WIPP.

According to climatic modeling, the jet stream shifted northward following the gradual retreat of the ice sheet after 18 ka BP (Figure 8), and the climate responded accordingly. By the Pleistocene/Holocene boundary approximately 11 ka BP, conditions were significantly warmer and drier than previously, although still dominated by winter storms and still wetter than today (Van Devender and others, 1987). Major decreases in total precipitation and the shift toward the modern monsoonal climate did not occur until the margins of the ice sheet had retreated into northeastern Canada in the early Holocene.

Evidence for the late Pleistocene and early Holocene drying trend comes from several sources. In contrast to the northern Great Basin, where lake levels continued to rise until between 15 and 13.5 ka BP (Benson and others, 1990), lake levels in southern New Mexico and the surrounding region decreased following the glacial maximum. Permanent water disappeared from late-Pleistocene lakes in the Estancia Valley between 12 and 11 ka BP, following a series of fluctuations in lake levels with progressively lower high stands at approximately 19, 17, and 13 ka BP (Allen, 1991). Cochise (the modern Willcox Playa) in southeastern Arizona was dry after 8.5 ka BP, following two high stands prior to 14 ka BP and a third between 14 and 13 ka BP (Waters, 1989). Modeling of lake levels in the San Agustin Plains shows high stands at progressively lower elevations at approximately 22, 19, 17, and 14 ka BP (Phillips and others, 1992). Water remained in lakes in the San Agustin Plains until 5 ka BP, but ostracode assemblages suggest an increase in salinity by 8 ka BP, and the pollen record shows a gradual shift

at that location from a spruce-pine forest 18 to 15 ka BP to a juniper-pine forest by 10 ka BP (Markgraf and others, 1984). Packrat middens in Eddy County, New Mexico, indicate that desert-grassland and desert-scrub communities predominated at lower elevations between 10.5 and 10 ka BP (Van Devender, 1980). Soil studies indicate drier conditions at Lubbock Lake after 10 ka BP, although marshes and small lakes persisted at the site until the construction of a dam and reservoir in 1936 (Holliday and Allen, 1987). Based on a decrease in diversity of both terrestrial and aquatic gastropod species, Pierce (1987) estimated a drop in annual precipitation at Lubbock Lake from a high of 80 cm/yr (nearly twice the modern level at that location of 45 cm/yr) at 12 ka BP to 40 cm/yr by 7 ka BP.

Coincident with this decrease in precipitation, evidence from vole remains recovered from caves in southern New Mexico (Harris, 1988) and from plant communities throughout the southwestern United States (Van Devender and others, 1987) indicates a rise in summer temperatures. Mean annual temperatures interpreted from the isotopic composition of groundwater samples from northwestern New Mexico also show a sharp rise in the early Holocene (Phillips and others, 1986).

By middle-Holocene time, the climate was similar to that of the present, with hot, monsoon-dominated summers and cold, dry winters. The pattern has persisted to the present, but not without significant local variations. Soil studies show the southern High Plains were drier from 6.5 to 4.5 ka BP (Holliday, 1989b) than before or since. Gastropod data from Lubbock Lake indicate the driest conditions from 7 to 5 ka BP (precipitation approximately 90 percent of present, mean annual temperature 2.5°C higher than present), with a cooler and wetter period at 1 ka BP (precipitation approximately 145 percent of present, mean annual temperature 2.5°C lower than present) (Pierce, 1987). Plant assemblages from southwestern Arizona suggest steadily decreasing precipitation from the middle Holocene to the present, except for a brief wet period around 990 years ago (Van Devender and others, 1987). Stratigraphic work at Lake Cochise shows two mid-Holocene lake stands, one near or before 5.4 ka BP and one between or before 3 to 4 ka BP, but both were relatively short-lived, and neither reached the maximum depths of the late-Pleistocene high stand that existed before 14 ka BP (Waters, 1989).

Precipitation maxima during these Holocene wet periods were less in both magnitude and duration than those of the late Pleistocene. Enzel and others (1989) observed comparable Holocene wet periods recorded in playa deposits in the Mojave Desert  $3620\pm70$  and  $390\pm90$  years ago, and related them to short-term changes in global circulation patterns that resulted in increased winter storm activity in the region. Historical records over the last several hundred years indicate numerous lower intensity climatic

fluctuations, some too short in duration to affect floral and faunal assemblages, which may also be the result of temporary changes in global circulation (Neilson, 1986). Sunspot cycles and the related changes in the amount of energy emitted by the sun have been linked to historical climatic changes elsewhere in the world (e.g., Lamb, 1972), but the validity of the correlation is uncertain (Robock, 1979; Stuiver, 1980). Correlations also have been proposed between volcanic activity and climatic change (Robock, In general, however, 1979; Palais and Sigurdsson, 1989; Bryson, 1989). causes for past short-term changes are unknown, and it is impossible at present to predict the amplitude or frequency of recurrence. uncertainty, the past record does support the conclusion that future shortterm fluctuations in southeastern New Mexico will not be as severe as the long-term climatic changes created by major ice sheets in the northern Full-glacial conditions remain a conservative upper limit for mean annual precipitation at the WIPP during the next 10 ka.

### 7. Climatic Implications of Data from WIPP Groundwater Samples

Isotopic data from groundwater samples collected in the vicinity of the WIPP from the Late Permian Rustler and Dewey Lake Formations that overlie the Salado Formation are generally consistent with the climatic changes described above. Lambert (1986) and Lambert and Harvey (1987) concluded that although deuterium/hydrogen and 180/160 ratios indicate a meteoric origin for water in the confined aquifers, they are sufficiently distinct from modern surface water values to suggest that the contribution of modern recharge to the system is slight. Chapman (1986) disagreed with this interpretation, noting similar ratios in the presumably young waters of the Roswell Artesian Basin immediately to the north, and she concluded that stable-isotope data from the WIPP area do not permit definitive interpretations about the age of the groundwater. Tritium data are less ambiguous. Low tritium levels in all WIPP-area samples indicate minimal contributions from the atmosphere since 1950 (Lambert, 1987; Lambert and Harvey, 1987). The four internally consistent radiocarbon analyses currently available for water samples from the Rustler and Dewey Lake Formations support this interpretation. minimum ages in each case are between 12 and 16 ka, suggesting that both units have had little recharge since the period immediately following the late Pleistocene glacial maximum (Lambert and Harvey, 1987). Carter (1987) presented uranium isotope data that also support this observed high 234U/238U activity ratios require a interpretation: conservative minimum residence time in the Culebra Dolomite of several thousands of years and more probably reflect minimum ages of 10 to 30 ka. Chapman (1988) questioned the validity of equating isotope residence times with groundwater age, but agreed that high 234U/238U activity ratios occur in regions of low transmissivity, where flow is presumably slower and residence times are longer.

Lambert (1991) used groundwater isotope data, along with supporting evidence from  $87 \, \mathrm{Sr}/86 \, \mathrm{Sr}$  ratios in vein fillings, to argue that the Rustler Formation has been essentially a closed hydrologic system for the last 12 ka. In his interpretation, significant recharge last occurred during the late Pleistocene, and the present flow field reflects the slow draining of the aquifer. If this interpretation is correct, recharge may not occur again until precipitation levels are substantially higher than at present.

Other data suggest that, isotopic evidence notwithstanding, some recharge may be occurring at the present. Anomalous increases in water levels have been observed at seven WIPP-area wells since 1988 (Beauheim, 1989). Recharge from the surface cannot be ruled out as a cause for these rises, although no specific link to precipitation events has been demonstrated. Other possible causes include decreases in discharge, changes in reservoir volume related to incomplete recovery from the transient pressure changes associated with the pumping test itself, changes in reservoir volume related to external changes in the regional stress field, or undetected recharge from other aquifers or from the surface through existing boreholes (Beauheim, 1989). Numerical modeling of groundwater flow in the WIPP area indicates that, although it is hydraulically possible for present flow to reflect late Pleistocene recharge (Davies, 1989), some component of modern vertical recharge is also compatible with observed conditions (Haug and others, 1987; Davies, 1989). Major ion chemical analyses of groundwater samples support the interpretation of vertical recharge south of the WIPP, where low salinities may be the result of mixing with fresh surface water (Chapman, 1988). Lambert (1991) suggests instead that water chemistry has remained essentially unchanged from the late Pleistocene and is a function of host rock composition, noting that groundwater salinity correlates well with the distribution of halite in the Rustler Formation.

Questions about recharge to the Rustler Formation and the true age of WIPP-area groundwater remain unanswered. In the absence of definitive data, this report makes no assumptions about groundwater age.

### 8. Discussion and Conclusions

Speculation about future climate variability must be based on observed past fluctuations. The largest global climatic changes in the last 2.5 Ma have been those associated with glaciation and deglaciation in the northern hemisphere. The high degree of consistency in both frequency and intensity

displayed in the glacial record indicates that an accurate interpretation of past climatic cycles does provide a useful guide for estimating future changes.

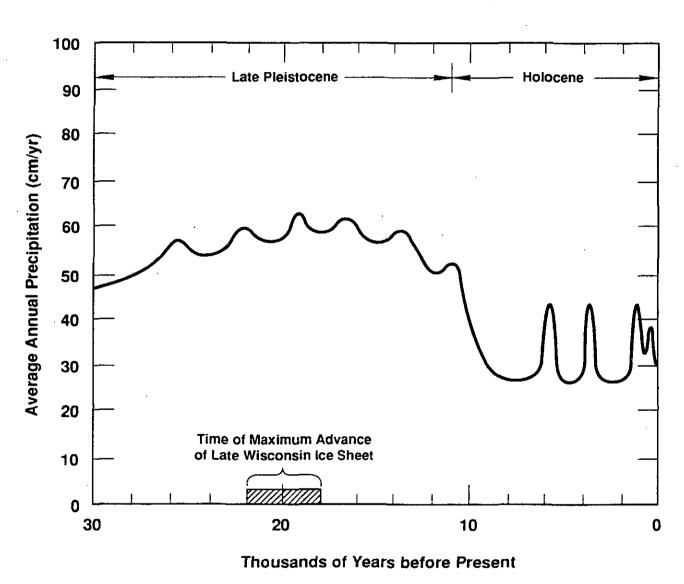
Geologic data from southeastern New Mexico and the surrounding region show repeated alternations of wetter and drier climates throughout the Floral, faunal, and lacustrine data permit detailed and Pleistocene. quantitative reconstructions of precipitation that can be linked directly to glacial events of the late Pleistocene and Holocene. Figure 9 shows estimated mean annual precipitation for the WIPP for the last 30 ka, interpolated from the composite regional data cited above and based on present average precipitation at the site of 30 cm/yr (Brinster, 1991). This plot should be interpreted with caution, because its resolution and accuracy are limited by the nature of the data used to construct it. faunal assemblages may change gradually and show only a limited response to climatic fluctuations that occur at frequencies higher than the typical life span of the organisms in question. For long-lived species such as trees, resolution may be limited to hundreds or even thousands of years (Neilson, Sedimentation in lakes and playas has the potential to record higher frequency fluctuations, including single-storm events, but only under a limited range of circumstances. Once water levels reach a spill point, for example, lakes show only a limited response to further increases in precipitation. Dry playas generally show little response to decreases in precipitation. A more complete record of precipitation would almost certainly show far more variability than that implied by the plot presented Specifically, Figure 9 may fail to record abnormal precipitation lows during the Holocene, it may underestimate the number of high-precipitation peaks during the same period, and it may underestimate the magnitude of relatively brief precipitation maxima during the late Pleistocene. Although the magnitude of the long-term shift in precipitation is adequately documented by the data reviewed here, the amplitude of the higher-frequency fluctuations in both the late Pleistocene and the Holocene is not well constrained, and the climate may have been wetter or drier than shown for some intervals.

With these observations in mind, three significant conclusions can be drawn from the climatic record of southeastern New Mexico and the surrounding region. First, maximum precipitation in southeastern New Mexico in the past coincided with the maximum advance of the North American ice sheet. Minimum precipitation occurred after the ice sheet had retreated to its present limits. Second, past maximum long-term average precipitation levels were roughly twice present levels. Minimum levels may have been 90 percent of present levels. Third, short-term fluctuations in precipitation have occurred during both the glacial maximum and the present, relatively dry,

interglacial period, but fluctuations during the present interglacial period have not exceeded the upper limits of the glacial maximum.

It would be unrealistic to attempt a direct extrapolation of the precipitation curve of Figure 9 into the future. Too little is known about the relatively short-term behavior of global circulation patterns, and it is at present impossible to predict the probability of a recurrence of a wetter climate such as that of approximately 1000 years ago. The long-term stability of patterns of glaciation and deglaciation, however, do permit the conclusion that future climatic extremes are unlikely to exceed those of the late Pleistocene. Furthermore, the periodicity of glacial events suggests that a return to full glacial conditions is highly unlikely within the next 10,000 years.

### **Estimated Average Annual Precipitation**



TRI-6342-299-4

Figure 9. Estimated mean annual precipitation at the WIPP during the late Pleistocene and Holocene. Amplitudes of relatively high-frequency fluctuations are less well constrained than the amplitude of the shift from glacial conditions of the Pleistocene to interglacial conditions of the Holocene. Data from Van Devender and others (1987); Pierce (1987); Waters (1989); Allen (1991); Phillips and others (1992); and other sources cited in text.

### 9. LITERATURE CITED

- Allen, B.D. 1991. "Effect of Climatic Change on Estancia Valley, New Mexico: Sedimentation and Landscape Evolution in a Closed-Drainage Basin," Field Guide to Geologic Excursions in New Mexico and Adjacent Areas of Texas and Colorado. Eds. B. Julian and J. Zidek. New Mexico Bureau of Mines and Mineral Resources Bulletin 137. Socorro, NM: New Mexico Bureau of Mines and Mineral Resources. 166-171.
- Anderson, R.Y. 1984. "Orbital Forcing of Evaporite Sedimentation,"

  Milankovitch and Climate: Understanding the Response to Astronomical

  Forcing, Proceedings of the NATO Advanced Research Workshop on

  Milankovitch and Climate, Palisades, NY, November 30-December 4, 1982.

  Eds. A Berger, J. Imbrie, J. Hays, G. Kukla, and B. Saltzman. Boston,

  MA: D. Reidel Publishing Company, Pt. 1, 147-162.
- Andrews, J.T. 1987. "The Late Wisconsin Glaciation and Deglaciation of the Laurentide Ice Sheet," North America and Adjacent Oceans During the Last Deglaciation. Eds. W.F. Ruddimen and H.E. Wright, Jr. The Geology of North America Volume K-3. Boulder, CO: Geological Society of America, Inc. 13-37.
- Bachhuber, F.W. 1989. "The Occurrence and Paleolimnologic Significance of Cutthroat Trout (Oncorhynchus clarki) in Pluvial Lakes of the Estancia Valley, Central New Mexico," Geological Society of America Bulletin. Vol. 101 in no. 12, 1543-1551.
- Bachman, G.O. 1981. Geology of the Nash Draw, Eddy County, New Mexico, U.S. Geological Survey. Open-File Report 81-31. Denver, CO: U.S. Geological Survey.
- Bachman, G.O. 1987. Karst in Evaporites in Southeastern New Mexico. SAND86-7078. Albuquerque, NM: Sandia National Laboratories.
- Barnola, J.M., D. Raynaud, Y.S. Korotkevich, and C. Lorius. 1987. "Vostok Ice Core Provides 160,000-year Record of Atmospheric CO<sub>2</sub>," *Nature*. Vol. 329, no. 6138, 408-414.
- Beauheim, R.L. 1989. Interpretation of H-11b4 Hydraulic Tests and the H-11 Multipad Pumping Test of the Culebra Dolomite at the Waste Isolation Pilot Plant (WIPP) site. SAND89-0536. Albuquerque, NM: Sandia National Laboratories.

- Benson, L. [V.], and R.S. Thompson. 1987. "The Physical Record of Lakes in the Great Basin," North America and Adjacent Oceans During the Last Deglaciation. Eds. W.F. Ruddiman and H.E. Wright, Jr. The Geology of North America Volume K-3. Boulder, CO: Geological Society of America, Inc. 241-260.
- Benson, L.V., D.R. Currey, R.I. Dorn, K.R. Lajoie, C.G. Oviatt, S.W. Robinson, G.I. Smith, and S. Stine. 1990. "Chronology of Expansion and Contraction of Four Great Basin Lake Systems During the Past 35,000 Years," Palaeogeography, Palaeoclimatology, Palaeoecology. Vol. 78, no. 214, 241-286.
- Berger, A.L. 1984. "Accuracy and Frequency Stability of the Earth's Orbital Elements During the Quaternary," Milankovitch and Climate: Understanding the Response to Astronomical Forcing, Proceedings of the NATO Advanced Research Workshop on Milankovitch and Climate, Palisades, NY, November 30-December 4, 1982. Eds. A. Berger, J. Imbrie, J. Hays, G. Kukla, and B. Saltzman. Boston, MA: D. Reidel Publishing Company. Pt. 1, 3-39.
- Bertram-Howery, S.G., and R.L. Hunter. 1989. Plans for Evaluation of the Waste Isolation Pilot Plant's Compliance with EPA Standards for Radioactive Waste Management and Disposal. SAND88-2871. Albuquerque, NM: Sandia National Laboratories.
- Bertram-Howery, S.G., M.G. Marietta, R.P. Rechard, P.N. Swift, D.R. Anderson, B.L. Baker, J.E. Bean, Jr., W. Beyeler, K.F. Brinster, R.V. Guzowski, J.C. Helton, R.D. McCurley, D.K. Rudeen, J.D. Schreiber, and P. Vaughn. 1990. Preliminary Comparison with 40 CFR Part 191, Subpart B for the Waste Isolation Pilot Plant, December 1990. SAND90-2347. Albuquerque, NM: Sandia National Laboratories.
- Brakenridge, G.R. 1978. "Evidence for a Cold, Dry Full-Glacial Climate in the American Southwest," *Quaternary Research*. Vol. 9, no. 1, 22-40/
- Brinster, K.F. 1991. Preliminary Geohydrologic Conceptual Model of the Los Medaños Region Near the Waste Isolation Pilot Plant for the Purpose of Performance Assessment. SAND89-7147. Albuquerque, NM: Sandia National Laboratories.
- Bryant, V.M., Jr., and R. G. Holloway. 1985. "A Late-Quaternary Paleoenvironmental Record of Texas: An Overview of the Pollen Evidence," *Pollen Records of Late-Quaternary North American Sediments*. Eds. R.G. Holloway and V.M. Bryant, Jr., Dallas, TX: American Association of Stratigraphic Palynologists Foundation. 39-70.

- Bryson, R.A. 1989. "Late Quaternary Volcanic Modulation of Milankovitch Climate Forcing," *Theoretical and Applied Climatology*. Vol. 39, no. 3, 115-125.
- Caputo, M.V., and J.C. Crowell. 1985. "Migration of Glacial Centers Across Gondwana During Paleozoic Era," *Geological Society of America Bulletin*. Vol. 96, no. 8, 1020-1036.
- Chapman, J.B. 1986. Stable Isotopes in Southeastern New Mexico Groundwater: Implications for Dating Recharge in the WIPP Area. EEG-35. Santa Fe, NM: Environmental Evaluation Group, State of New Mexico.
- Chapman, J.B. 1988. Chemical and Radiochemical Characteristics of Groundwater in the Culebra Dolomite, Southeastern New Mexico. EEG-39. Santa Fe, NM: Environmental Evaluation Group, State of New Mexico.
- COHMAP Evaluation Group, [Cooperative Holocene Mapping Project] Members. 1988. "Climatic Changes of the Last 18,000 Years: Observations and Model Simulations," Science. Vol. 241, no. 4869, 1043-1052.
- Cole, F.W. 1975. Introduction to Meteorology. 2nd ed. New York, NY: John Wiley and Sons, Inc.
- Crowell, J.C., and L.A. Frakes. 1970. "Phanerozoic Glaciation and the Causes of Ice Ages," American Journal of Science. Vol. 268, no. 3, 193-224.
- Crowley, T.J., D.A. Short, J.G. Mengel, and G.R. North. 1986. "Role of Seasonality in the Evolution of Climate During the Last 100 Million Years," Science. Vol. 231, no. 4738, 579-584.
- Davies, P.B. 1989. Variable-Density Ground-Water Flow and Paleohydrology in the Waste Isolation Pilot Plant (WIPP) Region, Southeastern New Mexico. United States Geological Survey Open-File Report 88-490. Albuquerque, NM: U.S. Geological Survey.
- Elias, S.A. 1987. "Paleoenvironmental Significance of Late Quaternary Inspect Fossils from Packrat Middens in South-Central New Mexico," *The Southwestern Naturalist*. Vol. 32, no. 3, 383-390.
- Elias, S.A., and T.R. Van Devender. 1990. "Fossil Insect Evidence for Late Quaternary Climatic Change in the Big Bend Region, Chihauhuan Desert. Texas," Quaternary Research. Vol. 34, no. 2, 249-261.

- Enzel, Y., D.R. Cayan, R.Y. Anderson, and S.G. Wells. 1989. "Atmospheric Circulation During Holocene Lake Stands in the Mojave Desert: Evidence of Regional Climate Change," *Nature*. Vol. 341, no. 6237, 44-47.
- Forester, R.M. 1987. "Late Quaternary Paleoclimate Records from Lacustrine Ostracodes," North America and Adjacent Oceans During the Last Deglaciation. Eds. W.F. Ruddiman and H.E. Wright, Jr. The Geology of North America Volume K-3. Boulder, CO: Geological Society of America, Inc. 261-276.
- Galloway, R.W. 1970. "The Full-Glacial Climate in the Southwestern United States," Annals of the Association of American Geographers. Vol. 60, no. 2, 245-256.
- Galloway, R.W. 1983. "Full-Glacial Southwestern United States: Mild and Wet or Cold and Dry?" Quaternary Research. Vol. 19, no. 1, 236-248.
- Hansen, J., I. Fung, A. Lacis, D. Rind, S. Lebedeff, R. Ruedy, and G. Russel. 1988. "Global Climate Changes as Forecast by Goddard Institute for Space Studies Three-Dimensional Model," *Journal of Geophysical Research*. Vol. 93, no. D8, 9341-9364.
- Harris, A.H. 1987. "Reconstruction of Mid-Wisconsin Environments in Southern New Mexico," *National Geographic Research*. Vol. 3, no. 2, 142-151.
- Harris, A.H. 1988. "Late Pleistocene and Holocene Microtus (Pitymys) (Rodentia: Cricetidae) in New Mexico," *Journal of Vertebrate Paleontology*. Vol. 8, no. 3, 307-313.
- Haug, A., V.A. Kelley, A.M. LaVenue, and J.F. Pickens. 1987. Modeling of Ground-Water Flow in the Culebra Dolomite at the Waste Isolation Pilot Plant (WIPP) Site: Interim Report. SAND86-7167. Albuquerque, NM: Sandia National Laboratories.
- Hays, J.D., J. Imbrie, and N.J. Shackleton. 1976. "Variations in the Earth's Orbit: pacemaker of the Ice Ages," *Science*. Vol. 194, no. 4270, 1121-1132.
- Heckel, P.H. 1986. "Sea-Level Curve for Pennsylvanian Eustatic Marine Transgressive-Regressive Depositional Cycles Along Midcontinent Outcrop Belt, North America," *Geology*. Vol. 14, no. 4, 330-334.

- Holliday, V.T. 1989a. "The Blackwater Draw Formation (Quaternary): A 1.4-plus-m.y. Record of Eolian Sedimentation and Soil Formation on the Southern High Plains," Geological Society of America Bulletin Vol. 101, no. 12, 1598-1607.
- Holliday, V.T. 1989b. "Middle Holocene Drought on the Southern High Plains," Quaternary Research. Vol. 31, no. 1, 74-82.
- Holliday, V.T., and B.L. Allen. 1987. "Geology and Soils," Lubbock Lake:

  Late Quaternary Studies on the Southern High Plains. Ed. E. Johnson
  College Station, TX: Texas A&M University Press. 14-21.
- Houghton, J.T., G.J. Jenkins, and J.J. Ephraums. 1990. Climate Change: The IPCC Scientific Assessment. New York, NY: Cambridge University Press.
- Hunter, R.L. 1985. A Regional Water Balance for the Waste Isolation Pilot Plant (WIPP) Site and Surrounding Area. SAND84-2233. Albuquerque, NM: Sandia National Laboratories.
- Hyde, W.T., K-Y. Kim, T.J. Crowley, and G.R. North. 1990. "On the Relation Between Polar Continentality and Climate: Studies With a Nonlinear Seasonal Energy Balance Model," *Journal of Geophysical Research*. Vol. 95, no. Dl1, 18653-18668.
- Imbrie, J. 1985. "A theoretical Framework for the Pleistocene Ice Ages," Journal of the Geological Society. Vol. 142, pt. 3, 417-432.
- Imbrie, J., and J.Z. Imbrie. 1980. "Modeling the Climatic Response to Orbital Variations," Science. Vol. 207, no. 4434, 943-953.
- Imbrie, J., J.D. Hays, D.G. Martinson, A. McIntyre, A.C. Mix, J.J. Morley, N.G. Pisias, W.L. Prell, and N.J. Shackleton. 1984. "The Orbital Theory of Pleistocene Climate: Support from a Revised Chronology of the Marine \$180 Record," Understanding the Response to Astronomical Forcing Proceedings of the NATO Advanced Research Workshop on Milankovitch and Climate, Palisades, NY, November 30-December 4, 1982. Eds. A. Berger, J. Imbrie, J. Hays, G. Kukla, and B. Saltzman. Boston, MA: D. Reidel Publishing Company. Pt. 1, 269-305.
- Jouzel, J., C. Lorius, J.R. Petit, C. Genthon, N.I. Barkov, V.M. Kotlyakov, and V.M. Petrov. 1987. "Vostok Ice Core: A Continuous Isotope Temperature Record Over the Last Climatic Cycle (160,000 Years)," Nature. Vol. 329, no. 6138, 403-418.

- Kutzbach, J.E., and P.J. Guetter. 1986. "The Influence of Changing Orbital Parameters and Surface Boundary Conditions on Climate Simulations for the Past 18,000 Years," Journal of the Atmosphere Sciences. Vol. 43, no. 16, 1726-1759.
- Lamb, H.H. 1972. Climate: Present, Past and Future. London: Methuen and Co. Vol. 1.
- Lambert, S.J. 1986. "Stable-Isotope Studies of Groundwaters in Southeastern New Mexico," The Rustler Formation at the WIPP Site. EEG-34; SAND85-1978C. Santa Fe, NM: Environmental Evaluation Group, State of New Mexico.
- Lambert, S.J. 1987. Feasibility Study: Applicability of Geochronologic Methods Involving Radiocarbon and Other Nuclides to the Groundwater Hydrology of the Rustler Formation, Southeastern New Mexico. SAND86-1054. Albuquerque, NM: Sandia National Laboratories.
- Lambert, S.J. 1991. "Isotopic Constraints on the Rustler and Dewey Lake Groundwater Systems," Hydrogeochemical Studies of the Rustler Formation and Related Rocks in the Waste Isolation Pilot Plant Area, Southeastern New Mexico. Eds. M.D. Siegel, S.J. Lambert, and K.L. Robinson. SAND88-1096. Albuquerque, NM: Sandia National Laboratories.
- Lambert, S.J., and J.A. Carter. 1987. Uranium-Isotope Systematics in Groundwaters of the Rustler Formation, Northern Delaware Basin, Southeastern New Mexico. I: Principles and Methods. SAND87-0388. Albuquerque, NM: Sandia National Laboratories.
- Lambert, S.J., and D.M. Harvey. 1987. Stable-Isotope Geochemistry of Groundwaters in the Delaware Basin of Southeastern New Mexico. SAND87-0138. Albuquerque, NM: Sandia National Laboratories.
- Langway, C.C., Jr., H. Oeschger, and W. Dansgaard, eds. 1985. Greenland Ice Core: Geophysics, Geochemistry, and the Environment. Geophysical Monograph 33. Washington, D.C: American Geophysical Union.
- Manabe, S., and A.J. Broccoli. 1985. "The Influence of Continental Ice Sheets on the Climate of an Ice Age," *Journal of Geophysical Research*. Vol. 90, no. Dl, 2167-2190.
- Markgraf, V., J.P. Bradbury, R.M. Forester, W. McCoy, G. Singh, and R. [S]. Sternberg. 1983. "Paleoenvironmental Reassessment of the 1.6-million-year-old record from San Agustin Basin, New Mexico," in Socorro Region

- II, New Mexico Geological Society Thirty-Fourth Annual Field Conference, Socorro, NM, October 13-15, 1983. Ed. C.E. Chapin. New Mexico Geological Society Guidebook. Volume 34. Roswell, NM: New Mexico Geological Society. 291-297.
- Markgraf, V., J.P. Bradbury, R.M. Forester, G. Singh, and R.S. Sternberg. 1984. "San Agustin Plains, New Mexico: Age and Paleoenvironmental Potential Reassessed," Quaternary Research. Vol. 22, no. 3, 336-343.
- Martin, P.S., and P.J. Mehringer, Jr. 1965. "Pleistocene Pollen Analysis and Biogeography of the Southwest," *The Quaternary of the United States*. Eds. H.E. Wright, Jr. and D.G. Frey. Princeton, NJ. Princeton University Press. 433-451.
- Milankovitch, M.M. 1941. Canon of Insolation and the Ice-Age Problem.

  Koniglich Serbische Akademie, Beograd. (English translation by the Israel Program for Scientific Translations). U.S. Department of Commerce and National Science Foundation. (Available from National Technical Information Service, Springfield, VA).
- Mitchell, J.F.B. 1989. "The 'Greenhouse' Effect and Climate Change," Reviews of Geophysics. Vol. 27, no. 1, 115-139.
- Mix, A.C. 1987. "The Oxygen-Isotope Record of Glaciation," North America and Adjacent Oceans During the Last Deglaciation. Eds. W.F. Ruddiman and H.E. Wright, Jr. The Geology of North America Volume K-3. Boulder, CO: Geological Society of America, Inc. 111-135.
- Neilson, R.P. 1986. "High-Resolution Climatic Analysis and Southwest Biogeography," Science. Vol. 232, no. 4746, 27-34.
- NOAA (National Oceanic and Atmospheric Administration). 1989. Climatological Data, New Mexico. Vol. 93.
- Palais, J.M., and H. Sigurdsson. 1989. "Petrologic Evidence of Volatile Emissions from Major Historic and Pre-Historic Volcanic Eruptions," Understanding Climate Change. Eds. A. Berger, R.E. Dickinson, and J.W. Kidson. Geophysical Monograph 52, IUGG Volume 7. Washington, D.C: American Geophysical Union. 31-53.
- Phillips, F.M., L.A. Peeters, M.K. Tansey, and S.N. Davis. 1986. "Paleoclimatic Inferences from an Isotopic Investigation of Groundwater in the Central San Juan Basin, New Mexico," *Quaternary Research*. Vol. 26, no. 2, 179-193.

- Phillips, F.M., A.R. Campbell, C. Kruger, P.S. Johnson, R. Roberts, and E. Keyes. 1992. A reconstruction of the water balance in Western United States lake basins in response to climate change. New Mexico Water Resources Research Institute Report 269. Las Cruces, New Mexico.
- Pierce, H.G. 1987. "The Gastropods, with Notes on Other Invertebrates,"

  \*Iubbock Lake: Late Quaternary Studies on the Southern High Plains. Ed.

  \*E. Johnson. College Station, TX: Texas A&M University Press. 41-48.
- Reeves, C.C., Jr. 1973. "The Full-Glacial Climate of the Southern High Plains, West Texas," Journal of Geology. Vol. 81, no. 4, 693-704.
- Richmond, G.M. 1962. Correlation of Some Glacial Deposits in New Mexico. U.S. Geological Survey Professional Paper 450E. E121-E125.
- Robock, A. 1979. "The 'Little Ice Age': Northern Hemisphere Average Observations and Model Calculations," *Science*. Vol. 206, no. 4425, 1402-1404.
- Ruddiman, W.F. 1987. "Northern Oceans," North America and Adjacent Oceans
  During the Last Deglaciation. Eds. W.F. Ruddiman and H.E. Wright, Jr.
  The Geology of North America Volume K-3. Boulder, CO: Geological
  Society of America, Inc. 137-154.
- Ruddiman, W.F., and J.E. Kutzbach. 1989. "Forcing of Late Cenozoic Northern Hemisphere Climate by Plateau Uplift in Southern Asia and the American West," Journal of Geophysical Research. Vol. 94, no. D15, 18409-18427.
- Ruddiman, W.F., and H.E. Wright, Jr. 1987. "Introduction," North America and Adjacent Oceans During the Last Deglaciation. Eds. W.F. Ruddiman and H.E. Wright, Jr. The Geology of North America Volume K-3. Boulder, CO: Geological Society of America, Inc. 1-12.
- Schlesinger, M.E., and J.F.B. Mitchell. 1987. "Climate Model Simulations of the Equilibrium Climatic Response to Increased Carbon Dioxide," *Reviews of Geophysics*. Vol. 25, no. 4, 760-798.
- Schneider, S.H. 1990. "The Global Warming Debate Heats Up: An Analysis and Perspective," Bulletin of the American Meteorological Society. Vol. 71, no. 9, 1292-1304.
- Smith, L.N., and R.Y. Anderson. 1982. "Pleistocene-Holocene Climate of the Estancia Basin, Central New Mexico," Albuquerque Country II, New Mexico

- Geological Society, 33rd Annual Field Conference, Albuquerque, NM, November 4-6, 1982. Eds. J.F. Callender, J.A. Grambling, and S.G. Wells. New Mexico Geological Society Guidebook Vol. 33. Roswell, NM: New Mexico Geological Society. 347-350.
- Spaulding, W.G. 1986. Vegetation and Climates of the Last 45,000 Years in the Vicinity of the Nevada Test Site, South-Central Nevada. United States Geological Survey Professional Paper 1329. [Reston, VA]: U.S. Department of the Interior, Geological Survey.
- Spaulding, W.G., and L.J. Graumlich. 1986. "The Last Pluvial Climatic Episodes in the Deserts of Southwestern North America," *Nature*. Vol. 320, no. 6061, 441-444.
- Stuiver, M. 1980. "Solar Variability and Climatic Change During the Current Millenium," Nature. Vol. 286, no. 5776, 868-871.
- Swift, P.N. 1991. "Long-Term Climate Variability at the Waste Isolation Pilot Plant, Background Information Presented to the Expert Panel on Inadvertent Human Intrusion into the Waste Isolation Pilot Plant." Eds. R.V. Guzowski and M.M. Gruebel. SAND91-0928. Albuquerque, NM: Sandia National Laboratories.
- U.S. DOE (Department of Energy) and State of New Mexico. 1981, as modified.

  Agreement for Consultation and Cooperation" on WIPP by the State of New

  Mexico and U.S. Department of Energy, modified 11/30/84 and 8/4/87.
- U.S. EPA (Environmental Protection Agency). 1985. 40 CFR 191:
  "Environmental Standards for the Management and Disposal of Spent
  Nuclear Fuel, High-Level and Transuranic Radioactive Waste: Final
  Rule," Federal Register. Vol. 50, no. 182, 38066-38099.
- University of New Mexico. 1989. New Mexico Statistical Abstract 1989.

  Albuquerque, NM: University of New Mexico, Bureau of Business and Economic Research.
- Van Devender, T.R. 1980. "Holocene Plant Remains from Rocky Arroyo and Last Chance Canyon, Eddy County, New Mexico," *The Southwestern Naturalist*. Vol. 25, no. 3, 261-372.
- Van Devender, T.R. 1990. "Late Quaternary Vegetation and Climate of the Chihuahuan Desert, United States and Mexico," Eds. J.L. Betancourt, T.R. Van Devender, and P.S. Martin. Tucson, AZ: University of Arizona Press. 104-133.

- Van Devender, T.R., J.L. Betancourt, and M. Wimberly. 1984. "Biogeographic Implications of a Packrat Midden Sequence from the Sacramento Mountains, South-Central New Mexico," Quaternary Research. Vol. 22, no. 3, 344-360.
- Van Devender, T.R., R.S. Thompson, and J.L. Betancourt. 1987. "Vegetation History of the Deserts of Southwestern North America; The Nature and Timing of the Late Wisconsin-Holocene Transition," North America and Adjacent Oceans During the Last Deglaciation. Eds. W.F. Ruddiman and H.E. Wright, Jr. The Geology of North America. Volume K-3. Boulder, CO: Geological Society of America, Inc. 323-352.
- Washington, W.M., and G.A. Meehl. 1984. "Seasonal Cycle Experiment on the Climate Sensitivity Due to D doubling of CO<sub>2</sub> With an Atmospheric General Circulation Model Coupled to a Simple Mixed-Layer Ocean Model," *Journal of Geophysical Research*. Vol. 89, no. D6, 9475-9503.
- Waters, M.R. 1989. "Late Quaternary Lacustrine History and Paleoclimatic Significance of Pluvial Lake Cochise, Southeastern Arizona," Quaternary Research. Vol. 32, no. 1, 1-11.
- Wells, S.G., R.Y. Anderson, L.D. McFadden, W.J. Brown, Y. Enzel, and J-L. Miossec. 1989. Late Quaternary Paleohydrology of the Eastern Mojave River Drainage, Southern California: Quantitative Assessment of the Late Quaternary Hydrologic Cycle in Large Arid Watersheds. WRRI Report No. 242. Las Cruces, NM: New Mexico Water Resources Research Institute..
- Wilson, C.A., and J.F.B. Mitchell. 1987. "A Doubled CO<sub>2</sub> Climate Sensitivity Experiment With a Global Climate Model Including a Simple Ocean, *Journal of Geophysical Research*. Vol. 92, no. D11, 13,315-13,343.
- Winograd, I.J., B.J. Szabo, T.B. Coplen, and A.C. Riggs. 1988. "A 250,000-Year Climatic Record from Great Basin Vein Calcite: Implications for Milankovitch Theory," *Science*. Vol. 242, no. 4883, 1275-1280.

# PERFORMANCE ASSESSMENT DISTRIBUTION LIST

## **Federal Agencies**

US Department of Energy (2)
Office of Environmental Restoration
and Waste Management

Attn: L.P. Duffy, EM-1 C. Frank, EM-50

Washington, DC 20585

US Department of Energy (3)
Office of Environmental Restoration
and Waste Management

Attn: M. Frei, EM-34 (Trevion II) Director, Waste Management Projects Washington, DC 20585-0002

US Department of Energy Office of Environmental Restoration and Waste Management

Attn: J. Lytle, EM-30 (Trevion II) Washington, DC 20585-0002

US Department of Energy Office of Environmental Restoration and Waste Management

Attn: S. Schneider, EM-342 (Trevion II)

Washington, DC 20585-0002

US Department of Energy (3) WIPP Task Force

Attn: G.H. Daly

S. Fucigna

J. Rhoderick

12800 Middlebrook Rd.

Suite 400

Germantown, MD 20874

US Department of Energy (4)
Office of Environment, Safety and
Health

Attn: R.P. Berube, EH-20

C. Borgstrum, EH-25

R. Pelletier, EH-231

K. Taimi, EH-232

Washington, DC 20585

US Department of Energy (4)
WIPP Project Integration Office

Attn: W.J. Arthur III

L.W. Gage

P.J. Higgins

D.A. Olona

PO Box 5400

Albuquerque, NM 87115-5400

US Department of Energy (11)

WIPP Project Site Office (Carlsbad)

Attn: A. Hunt (4)

V. Daub (4)

J. Lippis

K. Hunter

R. Becker

PO Box 3090

Carlsbad, NM 88221-3090

US Department of Energy, (5)
Office of Civilian Radioactive Waste
Management

Attn: Deputy Director, RW-2
Associate Director, RW-10
Office of Program
Administration and

Resources Management Associate Director, RW-20

Office of Facilities

Siting and Development Associate Director, RW-30

Office of Systems

Integration and Regulations

Associate Director, RW-40 Office of External

Relations and Policy

Office of Geologic Repositories Forrestal Building Washington, DC 20585

US Department of Energy

Attn: National Atomic Museum Library

Albuquerque Operations Office

PO Box 5400

Albuquerque, NM 87185

US Department of Energy Research & Waste Management Division Attn: Director PO Box E Oak Ridge, TN 37831

US Department of Energy (2) Idaho Operations Office Fuel Processing and Waste Management Division 785 DOE Place Idaho Falls, ID 83402

US Department of Energy Savannah River Operations Office Defense Waste Processing Facility Project Office Attn: W.D. Pearson PO Box A Aiken, SC 29802

US Department of Energy (2)
Richland Operations Office
Nuclear Fuel Cycle & Production
Division
Attn: R.E. Gerton
825 Jadwin Ave.
PO Box 500
Richland, WA 99352

US Department of Energy (3)
Nevada Operations Office
Attn: J.R. Boland
D. Livingston
P.K. Fitzsimmons
2753 S. Highland Drive
Las Vegas, NV 87183-8518

US Department of Energy (2) Technical Information Center PO Box 62 Oak Ridge, TN 37831

US Department of Energy (2) Chicago Operations Office Attn: J.C. Haugen 9800 South Cass Avenue Argonne, IL 60439

US Department of Energy Los Alamos Area Office 528 35th Street Los Alamos, NM 87544 US Department of Energy (3)
Rocky Flats Area Office
Attn: W.C. Rask
G. Huffman
T. Lukow
PO Box 928
Golden, CO 80402-0928

US Department of Energy Dayton Area Office Attn: R. Grandfield PO Box 66 Miamisburg, OH 45343-0066

US Department of Energy Attn: E. Young Room E-178 GAO/RCED/GTN Washington, DC 20545

US Bureau of Land Management 101 E. Mermod Carlsbad, NM 88220

US Bureau of Land Management New Mexico State Office PO Box 1449 Santa Fe, NM 87507

US Environmental Protection
Agency (2)
Office of Radiation Protection
Programs (ANR-460)
Attn: R. Guimond (2)
Washington, DC 20460

US Nuclear Regulatory Commission Division of Waste Management Attn: H. Marson Mail Stop 4-H-3 Washington, DC 20555

US Nuclear Regulatory Commission (4) Advisory Committee on Nuclear Waste Attn: D. Moeller

M.J. Steindler P.W. Pomeroy W.J. Hinze 7920 Norfolk Avenue Bethesda, MD 20814 Defense Nuclear Facilities Safety Board

Attn: D. Winters 625 Indiana Avenue, NW Suite 700 Washington, DC 20004

Nuclear Waste Technical Review Board (2)

Attn: D.A. Deere
S.J.S. Parry
Suite 910
1100 Wilson Blvd.
Arlington, VA 22209-2297

Energy and Science Division Office of Management and Budget Attn: K. Yuracko 725 17th Street NW Washington, DC 20503

US Geological Survey (2) Water Resources Division Attn: C. Peters Suite 200 4501 Indian School, NE Albuquerque, NM 87110

## State Agencies

Environmental Evaluation Group (5) Attn: R. Neill Suite F-2 7007 Wyoming Blvd., NE Albuquerque, NM 87109

New Mexico Bureau of Mines and Mineral Resources Socorro, NM 87801

New Mexico Energy, Minerals and Natural Resources Department Attn: Librarian 2040 South Pacheco Santa Fe, NM 87505 New Mexico Energy, Minerals and
Natural Resources Department
New Mexico Radioactive Task Force (2)
(Governor's WIPP Task Force)
Attn: A. Lockwood, Chairman
C. Wentz, Coordinator/Policy
Analyst
2040 South Pacheco
Santa Fe, NM 87505

Bob Forrest Mayor, City of Carlsbad PO Box 1569 Carlsbad, NM 88221

Executive Director
Carlsbad Department of Development
Attn: C. Bernard
PO Box 1090
Carlsbad, NM 88221

New Mexico Environment Department Secretary of the Environment Attn: J. Espinosa (3) PO Box 968 1190 St. Francis Drive Santa Fe, NM 87503-0968

New Mexico Environment Department Attn: P. McCasland WIPP Project Site Office PO Box 3090 Carlsbad, NM 88221-3090

New Mexico State Engineer's Office Attn: M. Chudnoff PO Box 25102 Santa Fe, NM 87504-5102

# Advisory Committee on Nuclear Facility Safety

John F. Ahearne Executive Director, Sigma Xi 99 Alexander Drive Research Triangle Park, NC 27709

James E. Martin 109 Observatory Road Ann Arbor, MI 48109

# WIPP Panel of National Research Council's Board on Radioactive Waste Management

Charles Fairhurst, Chairman Department of Civil and Mineral Engineering University of Minnesota 500 Pillsbury Dr., SE Minneapolis, MN 55455-0220

John O. Blomeke 3833 Sandy Shore Drive Lenoir City, TN 37771-9803

John D. Bredehoeft
Western Region Hydrologist
Water Resources Division
US Geological Survey (M/S 439)
345 Middlefield Road
Menlo Park, CA 94025

Fred M. Ernsberger 1325 NW 10th Avenue Gainsville, FL 32601

Rodney C. Ewing Department of Geology University of New Mexico 200 Yale, NE Albuquerque, NM 87131

B. John Garrick PLG, Inc. Suite 400 4590 MacArthur Blvd. Newport Beach, CA 92660-2027

Leonard F. Konikow US Geological Survey 431 National Center Reston, VA 22092

Jeremiah O'Driscoll 505 Valley Hill Drive Atlanta, GA 30350

Christopher Whipple Clement International Corp. 160 Spear St. Suite 1380 San Francisco, CA 94105-1535 National Research Council (3)
Board on Radioactive
Waste Management
RM HA456
Attn: P.B. Myers,
Staff Director (2)
G.J. Grube
2101 Constitution Avenue
Washington, DC 20418

#### **Performance Assessment Peer Review Panel**

G. Ross Heath
College of Ocean and
Fishery Sciences HN-15
583 Henderson Hall
University of Washington
Seattle, WA 98195

Thomas H. Pigford
Department of Nuclear Engineering
4159 Etcheverry Hall
University of California
Berkeley, CA 94720

Thomas A. Cotton JK Research Associates, Inc. 4429 Butterworth Place, NW Washington, DC 20016

Robert J. Budnitz President, Future Resources Associates, Inc. 2000 Center Street Suite 418 Berkeley, CA 94704

C. John Mann
Department of Geology
245 Natural History Bldg.
1301 West Green Street
University of Illinois
Urbana, IL 61801

Frank W. Schwartz
Department of Geology and Mineralogy
The Ohio State University
Scott Hall
1090 Carmack Rd.
Columbus, OH 43210

## **National Laboratories**

Argonne National Laboratory (2)

Attn: A. Smith

D. Tomasko

9700 South Cass, Bldg. 201

Argonne, IL 60439

Battelle Pacific Northwest Laboratory (3)

(3)

Attn: R.E. Westerman

S. Bates

H.C. Burkholder

Battelle Boulevard

Richland, WA 99352

Los Alamos National Laboratory

Attn: B. Erdal, CNC-11

PO Box 1663

Los Alamos, NM 87545

Los Alamos National Laboratory

Attn: A. Meijer

Mail Stop J514

PO Box 1663

Los Alamos, NM 87545

Los Alamos National Laboratory (3)

HSE-8

Attn: M. Enoris

L. Soholt

J. Wenzel

PO Box 1663

Los Alamos, NM 87545

Los Alamos National Laboratory

EM - 7

Attn: S. Kosiewicz

Mail Stop J595

PO Box 1663

Los Alamos, NM 87545

Oak Ridge National Laboratory

Martin Marietta Systems, Inc.

Attn: J. Setaro

PO Box 2008, Bldg. 3047

Oak Ridge, TN 37831-6019

Savannah River Laboratory (3)

Attn: N. Bibler

M.J. Plodinec

G.G. Wicks

Aiken, SC 29801

Savannah River Plant (2)

Attn: R.G. Baxter

Building 704-S

K.W. Wierzbicki

Building 703-H

Aiken, SC 29808-0001

# Corporations/Members of the Public

Benchmark Environmental Corp. (3)

Attn: C. Frederickson

K. Lickliter

4501 Indian School, NE

Suite 105

Albuquerque, NM 87110

Deuel and Associates, Inc.

Attn: R.W. Prindle

7208 Jefferson, NE

Albuquerque, NM 87109

Disposal Safety, Inc.

Attn: B. Ross

Suite 314

1660 L Street, NW

Washington, DC 20006

Ecodynamics Research Associates (2)

Attn: P. Roache

R. Blaine

PO Box 9229

Albuquerque, NM 87119-9229

EG & G Idaho (3)

1955 Fremont Street

Attn: C. Atwood

C. Hertzler

T.I. Clements

Idaho Falls, ID 83415

Geomatrix

Attn: K. Coppersmith

100 Pine Street #1000

San Francisco, CA 94111

Golder Associates, Inc. (3)

Attn: M. Cunnane

R. Kossik

I. Miller

4104 148th Avenue, NE

Redmond, WA 98052

In-Situ, Inc. (2)
Attn: S.C. Way
C. McKee
209 Grand Avenue
Laramie, WY 82070

INTERA, Inc. Attn: A.M. LaVenue 8100 Mountain Road, NE Suite 213 Albuquerque, NM 87110

INTERA, Inc. Attn: J.F. Pickens Suite #300 6850 Austin Center Blvd. Austin, TX 78731

INTERA, Inc. Attn: W. Stensrud PO Box 2123 Carlsbad, NM 88221

INTERA, Inc. Attn: W. Nelson 101 Convention Center Drive Suite 54% Las Vegas, NV 89109

IT Corporation (2)
Attn: R.F. McKinney
J. Myers
Regional Office - Suite 700
5301 Central Avenue, NE
Albuquerque, NM 87108

MACTEC (2)
Attn: J.A. Thies
D.K. Duncan
8418 Zuni Road, SE
Suite 200
Albuquerque, NM 87108

Pacific Northwest Laboratory Attn: B. Kennedy Battelle Blvd. PO Box 999 Richland, WA 99352 RE/SPEC, Inc. (2) Attn: W. Coons Suite 300 4775 Indian School, NE Albuquerque, NM 87110

RE/SPEC, Inc. Attn: J.L. Ratigan PO Box 725 Rapid City, SD 57709

Reynolds Elect/Engr. Co., Inc. Building 790, Warehouse Row Attn: E.W. Kendall PO Box 98521 Las Vegas, NV 89193-8521

Roy F. Weston, Inc. CRWM Tech. Supp. Team Attn: C.J. Noronha 955 L'Enfant Plaza, SW North Building, Eighth Floor Washington, DC 20024

Science Applications International Corporation (SAIC) Attn: H.R. Pratt, 10260 Campus Point Drive San Diego, CA 92121

Science Applications International
Corporation (2)
Attn: G. Dymmel
C.G. Pflum
101 Convention Center Dr.
Las Vegas, NV 89109

Science Applications International Corporation (2) Attn: M. Davis J. Tollison 2109 Air Park Road, SE Albuquerque, NM 87106

Science Applications International
Corporation (2)
Attn: J. Young
D. Lester
18706 North Creek Parkway
Suite 110
Bothell, WA 98011

Southwest Research Institute
Center for Nuclear Waste Regulatory
Analysis (2)
Attn: P.K. Nair
6220 Culebra Road

San Antonio, TX 78228-0510

City of Albuquerque Public Works Department Utility Planning Division Attn: W.K. Summers PO Box 1293 Albuquerque, NM 87103

Systems, Science, and Software (2)

Attn: E. Peterson

P. Lagus

Box 1620

La Jolla, CA 92038

TASC

Attn: S.G. Oston 55 Walkers Brook Drive Reading, MA 01867

Tech Reps, Inc. (6)

Attn: J. Chapman

- V. Gilliland
- D. Marchand
- J. Stikar
- P. Oliver
- D. Scott

5000 Marble, NE

Suite 222

Albuquerque, NM 87110

Tolan, Beeson, & Associates

Attn: T.L. Tolan 2320 W. 15th Avenue Kennewick, WA 99337

TRW Environmental Safety Systems (TESS)

Attn: I. Saks

10306 Eaton Place

Suite 300

Fairfax, VA 22030

Westinghouse Electric Corporation (5)

Attn: Library

L. Trego

C. Cox

L. Fitch

R.F. Kehrman

PO Box 2078

Carlsbad, NM 88221

Westinghouse Hanford Company

Attn: D. Wood

PO Box 1970

Richland, WA 99352

Western Water Consultants

Attn: D. Fritz

1949 Sugarland Drive #134

Sheridan, WY 82801-5720

Western Water Consultants

Attn: P.A. Rechard

PO Box 4128

Laramie, WY 82071

Neville Cook

Rock Mechanics Engineering

Mine Engineering Dept.

University of California

Berkeley, CA 94720

P. Drez

8816 Cherry Hills Road, NE Albuquerque, NM 87111

D.W. Powers

Star Route Box 87

Anthony, TX 79821

Shirley Thieda

PO Box 2109, RR1

Bernalillo, NM 87004

Jack Urich

c/o CARD

144 Harvard, SE

Albuquerque, NM 87106

#### Universities

University of California
Mechanical, Aerospace, and
Nuclear Engineering Department (2)
Attn: W. Kastenberg
D. Browne
5532 Boelter Hall
Los Angeles, CA 90024

University of Hawaii at Hilo Attn: S. Hora Business Administration Hilo, HI 96720-4091

University of New Mexico Geology Department Attn: Library Albuquerque, NM 87131

University of New Mexico Research Administration Attn: H. Schreyer 102 Scholes Hall Albuquerque, NM 87131

University of Wyoming Department of Civil Engineering Attn: V.R. Hasfurther Laramie, WY 82071

University of Wyoming Department of Geology Attn: J.I. Drever Laramie, WY 82071

University of Wyoming
Department of Mathematics
Attn: R.E. Ewing
Laramie, WY 82071

### Libraries

Thomas Brannigan Library Attn: D. Dresp 106 W. Hadley St. Las Cruces, NM 88001 Hobbs Public Library Attn: M. Lewis 509 N. Ship Street Hobbs, NM 88248

New Mexico State Library Attn: N. McCallan 325 Don Gaspar Santa Fe, NM 87503

New Mexico Tech Martin Speere Memorial Library Campus Street Socorro, NM 87810

New Mexico Junior College Pannell Library Attn: R. Hill Lovington Highway Hobbs, NM 88240

Carlsbad Municipal Library WIPP Public Reading Room Attn: L. Hubbard 101 S. Halagueno St. Carlsbad, NM 88220

University of New Mexico General Library Government Publications Department Albuquerque, NM 87131

## NEA/Performance Assessment Advisory Group (PAAC)

P. Duerden ANSTO Lucas Heights Research Laboratories Private Mail Bag No. 1 Menai, NSW 2234, AUSTRALIA

Gordon S. Linsley
Division of Nuclear Fuel Cycle and
Waste Management
International Atomic Energy Agency
PO Box 100
A-1400 Vienna, AUSTRIA

Nicolo Cadelli Commission of the European Communities 200, Rue de la Loi B-1049 Brussels, BELGIUM

R. Heremans
 Organisme Nationale des Déchets

 Radioactifs et des Matières
 Fissiles

 ONDRAF
 Place Madou 1, Boitec 24/25
 B-1030 Brussels, BELGIUM

J. Marivoet Centre d'Etudes de l'Energie Nucléaire CEN/SCK Boeretang 200 B-2400 Mol, BELGIUM

P. Conlon
Waste Management Division
Atomic Energy Control Board (AECB)
PO Box 1046
Ottawa, Canada KIP 559, CANADA

A.G. Wikjord
Manager, Environmental and Safety
Assessment Branch
Atomic Energy of Canada Limited
Whiteshell Nuclear Research
Establishment
Pinewa, Manitoba ROE 1LO, CANADA

Jukka-Pekka Salo Teollisuuden Voima Oy (TVO) Fredrikinkatu 51-53 B SF-00100 Helsinki, FINLAND

Timo Vieno
Technical Research Centre of Finland
(VTT)
Nuclear Energy Laboratory
PO Box 208
SF-02151 Espoo, FINLAND

Timo Äikäs Teollisuuden Voima Oy (TVO) Fredrikinkatu 51-53 B SF-00100 Helsinki, FINLAND M. Claude Ringeard
Division de la Sécurité et de la
Protection de l'Environment (DSPE)
Commissariat á l'Energie Atomique
Agence Nationale pour la Gestion des
Déchets Radioactifs (ANDRA)
Route du Panorama Robert Schuman
B. P. No. 38
F-92266 Fontenay-aux-Roses Cedex
FRANCE

Gérald Ouzounian
Agence Nationale pour la Gestion des
Déchets Radioactifs (ANDRA)
Route du Panorama Robert Schuman
B. P. No. 38
F-92266 Fontenay-aux-Roses Cedex
FRANCE

Claudio Pescatore
Division of Radiation Protection and
Waste Management
OECD Nuclear Energy Agency
38, Boulevard Suchet
F-75016 Paris, FRANCE

M. Dominique Greneche Commissariat á l'Energie Atomique IPSN/DAS/SASICC/SAED B. P. No. 6 F-92265 Fontenay-aux-Roses Cedex, FRANCE

Robert Fabriol
Bureau de Recherches Géologiques et
Miniéres (BRGM)
B. P. 6009
45060 Orléans Cedex 2, FRANCE

P. Bogorinski Gesellschaft für Reaktorsicherheit (GRS) mbH Schwertnergasse 1 D-5000 Köln 1, GERMANY

R. Storck GSF - Institut für Tieflagerung Theodor-Heuss-Strabe 4 D-3300 Braunschweig, GERMANY Ferrucio Gera ISMES S.p.A Via del Crociferi 44 I-00187 Rome, ITALY

Hiroyuki Umeki
Isolation System Research Program
Radioactive Waste Management Project
Power Reactor and Nuclear Fuel
Development Corporation (PNC)
1-9-13, Akasaka
Minato-ku
Tokyo 107, JAPAN

P. Carboneras Martinez ENRESA Calle Emilio Vargas 7 R-28043 Madrid, SPAIN

Tönis Papp Swedish Nuclear Fuel and Waste Management Co. Box 5864 S 102 48 Stockholm, SWEDEN

Conny Hägg
Swedish Radiation Protection Institute
(SSI)
Box 60204
S-104 01 Stockholm, SWEDEN

J. Hadermann
Paul Scherrer Institute
Waste Management Programme
CH-5232 Villigen PSI, SWITZERLAND

J. Vigfusson USK- Swiss Nuclear Safety Inspectorate Federal Office of Energy CH-5303 Würenlingen, SWITZERLAND

D.E. Billington
Departmental Manager - Assessment
Studies
Radwaste Disposal R&D Division
AEA Decommissioning & Radwaste
Harwell Laboratory, B60
Didcot Oxfordshire OX11 ORA
UNITED KINGDOM

. Grimwood Waste Management Unit BNFL Sellafield Seascale, Cumbria CA20 1PG UNITED KINGDOM

Alan J. Hooper UK Nirex Ltd Curie Avenue Harwell, Didcot Oxfordshire, OX11 ORH UNITED KINGDOM

Jerry M. Boak Yucca Mountain Project Office US Department of Energy PO Box 98608 Las Vegas, NV 89193

Seth M. Coplan (Chairman)
US Nuclear Regulatory Commission
Division of High-Level Waste
Management
Mail Stop 4-H-3
Washington, DC 20555

A.E. Van Luik INTERA/M&O The Valley Bank Center 101 Convention Center Dr. Las Vegas, NV 89109

# **NEA/PSAG User's Group**

Shaheed Hossain
Division of Nuclear Fuel Cycle and
Waste Management
International Atomic Energy Agency
Wagramerstrasse 5
PO Box 100
A-1400 Vienna, AUSTRIA

Alexander Nies (PSAC Chairman) Gesellschaft für Strahlen- und Institut für Tieflagerung Abteilung für Endlagersicherheit Theodor-Heuss-Strasse 4 D-3300 Braunschweig, GERMANY



Eduard Hofer
Gesellschaft für Reaktorsicherheit
(GRS) MBH
Forschungsgelände
D-8046 Garching, GERMANY

Andrea Saltelli Commission of the European Communities Joint Resarch Centre of Ispra I-21020 Ispra (Varese), ITALY

Alejandro Alonso Cátedra de Tecnología Nuclear E.T.S. de Ingenieros Industriales José Gutiérrez Abascal, 2 E-28006 Madrid, SPAIN

Pedro Prado CIEMAT Instituto de Tecnología Nuclear Avenida Complutense, 22 E-28040 Madrid, SPAIN

Miguel Angel Cuñado ENRESA Emilio Vargas, 7 E-28043 Madrid, SPAIN

Francisco Javier Elorza ENRESA Emilio Vargas, 7 E-28043 Madrid, SPAIN

Nils A. Kjellbert Swedish Nuclear Fuel and Waste Management Company (SKB) Box 5864 S-102 48 Stockholm, SWEDEN

Björn Cronhjort Swedish National Board for Spent Nuclear Fuel (SKN) Sehlsedtsgatan 9 S-115 28 Stockholm, SWEDEN

Richard A. Klos Paul-Scherrer Institute (PSI) CH-5232 Villingen PSI SWITZERLAND NAGRA (2)
Attn: C. McCombie
F. Van Dorp
Parkstrasse 23
CH-5401 Baden, SWITZERLAND

Daniel A. Galson
INTERA Information Technologies
Park View House, 14B Burton Street
Melton Mowbray
Leicestershire, LEI3, 1AE
UNITED KINGDOM

Brian G.J. Thompson

Department of the Environment

Her Majesty's Inspectorate of
Pollution

Room A5.33, Romney House

43 Marsham Street

London SWIP 2PY, UNITED KINGDOM

INTERA/ECL
Attn: T.J. Sumerling
Chiltern House
45 Station Road
Henley-on-Thames
Oxfordshire RG9 1AT, UNITED KINGDOM

US Nuclear Regulatory Commission (2)
Attn: R. Codell
N. Eisenberg
Mail Stop 4-H-3
Washington, DC 20555

Battelle Pacific Northwest Laboratories (PNL) Attn: P.W. Eslinger PO Box 999, MS K2-32 Richland, WA 99352

Center for Nuclear Waste Regulatory Analysis (CNWRA) Southwest Research Institute Attn: B. Sagar PO Drawer 28510 6220 Culebra Road San Antonio, TX 78284

## **Geostatistics Expert Working Group (GXG)**

Rafael L. Bras R.L. Bras Consulting Engineers 44 Percy Road Lexington, MA 02173

Jesus Carrera Universidad Politécnica de Cataluña E.T.S.I. Caminos Jordi, Girona 31 E-08034 Barcelona, SPAIN

Gedeon Dagan
Department of Fluid Mechanics and Heat
Transfer
Tel Aviv University
PO Box 39040
Ramat Aviv, Tel Aviv 69978, ISRAEL

Ghislain de Marsily (GXG Chairman) University Pierre et Marie Curie Laboratorie de Geologie Applique 4, Place Jussieu - T.26 - 5<sup>e</sup> etage 75252 Paris Cedex 05, FRANCE

Alain Galli Centre de Geostatistique Ecole des Mines de Paris 35 Rue St. Honore 77035 Fontainebleau, FRANCE



Steve Gorelick Department of Applied Earth Sciences Stanford University Stanford, CA 94305-2225

Peter Grindrod INTERA Information Technologies Ltd. Chiltern House, 45 Station Road Henley-on-Thames Oxfordshire, RG9 1AT, UNITED KINGDOM

Alan Gutjahr
Department of Mathematics
New Mexico Institute of Mining and
Technology
Socorro, NM 87801

C. Peter Jackson
Harwell Laboratory
Theoretical Studies Department
Radwaste Disposal Division
Bldg. 424.4
Oxfordshire Didcot Oxon OX11 ORA
UNITED KINDGOM

Peter Kitanidis 60 Peter Coutts Circle Stanford, CA 94305

Ray Mackay
Department of Civil Engineering
University of Newcastle Upon Tyne
Newcastle Upon Tyne NE1 7RU
UNITED KINGDOM

Dennis McLaughlin Parsons Laboratory Room 48-209 Department of Civil Engineering Massachusetts Institute of Technology Cambridge, MA 02139

Shlomo P. Neuman
College of Engineering and Mines
Department of Hydrology and Water
Resources
University of Arizona
Tucson, AZ 85721

Christian Ravenne Geology and Geochemistry Division Institut Francais du Pétrole 1 & 4, av. de Bois-Préau BP311 92506 Rueil Malmaison Cedex, FRANCE

Yoram Rubin Department of Civil Engineering University of California Berkeley, CA 94720

# Foreign Addresses

Studiecentrum Voor Kernenergie Centre D'Energie Nucleaire Attn: A. Bonne SCK/CEN Boeretang 200 B-2400 Mol, BELGIUM Atomic Energy of Canada, Ltd. (3) Whiteshell Research Estab.

Attn: M.E. Stevens

B.W. Goodwin

D. Wushke

Pinewa, Manitoba ROE 1LO, CANADA

Esko Peltonen Industrial Power Company Ltd. TVO Fredrikinkatu 51-53 SF-00100 Helsinki 10, FINLAND

Jean-Pierre Olivier OECD Nuclear Energy Agency (2) 38, Boulevard Suchet F-75016 Paris, FRANCE

D. Alexandre, Deputy DirectorANDRA31 Rue de la Federation75015 Paris, FRANCE

Claude Sombret
Centre D'Etudes Nucleaires
De La Vallee Rhone
CEN/VALRHO
S.D.H.A. BP 171
30205 Bagnols-Sur-Ceze, FRANCE

Bundesministerium fur Forschung und Technologie Postfach 200 706 5300 Bonn 2, GERMANY

Bundesanstalt fur Geowissenschaften und Rohstoffe Attn: M. Langer

Postfach 510 153

3000 Hanover 51, GERMANY

Gesellschaft fur Reaktorsicherheit
 (GRS) (2)

Attn: B. Baltes

W. Muller

Schwertnergasse 1

D-5000 Cologne, GERMANY

Hahn-Mietner-Institut fur Kernforschung Attn: W. Lutze Glienicker Strasse 100 100 Berlin 39, GERMANY

Institut fur Tieflagerung (2) Attn: K. Kuhn Theodor-Heuss-Strasse 4 D-3300 Braunschweig, GERMANY

Physikalisch-Technische Bundesanstalt Attn: P. Brenneke Postfach 33 45 D-3300 Braunschweig, GERMANY

Shingo Tashiro
Japan Atomic Energy Research
Institute
Tokai-Mura, Ibaraki-Ken
319-11, JAPAN

Netherlands Energy Research
Foundation (ECN)
Attn: L.H. Vons
3 Westerduinweg
PO Box 1
1755 ZG Petten, THE NETHERLANDS

Johan Andersson Swedish Nuclear Power Inspectorate Statens Kärnkraftinspektion (SKI) Box 27106 S-102 52 Stockholm, SWEDEN

Fred Karlsson Svensk Karnbransleforsorjning AB SKB Box 5864 S-102 48 Stockholm, SWEDEN

Nationale Genossenschaft fur die Lagerung Radioaktiver Abfalle (NAGRA) (2)

Attn: S. Vomvoris

P. Zuidema

Hardstrasse 73

CH-5430 Wettingen, SWITZERLAND

D.R. Knowles British Nuclear Fuels, plc Risley, Warrington, Cheshire WA3 6AS 1002607, UNITED KINGDOM

AEA Technology Attn: J.H. Rees D5W/29 Culham Laboratory Abington Oxfordshire OX14 3DB, UNITED KINGDOM

AEA Technology Attn: W.R. Rodwell 044/A31 Winfrith Technical Centre Dorchester Dorset DT2 8DH, UNITED KINGDOM

AEA Technology Attn: J.E. Tinson B4244 Harwell Laboratory Didcot, Oxfordshire OX11 ORA UNITED KINGDOM 6347 D.R. Schafer 6400 D.J. McCloskey 6400 N.R. Ortiz

6613 R.M. Cranwell 6613 R.L. Iman

6613 C. Leigh 6622 M.S.Y. Chu

7141 S.A. Landenberger (5)

7151 G.C. Claycomb

7613-2 Doc. Processing (10) DOE/OSTI

8523-2 Central Technical Files

9300 J.E. Powell 9310 J.D. Plimpton 9330 J.D. Kennedy

#### Internal

1 A. Narath O.E. Jones 20 J.C. Cummings 1502 D.K. Gartling 1511 D.L. Hartley 6000 E.D. Gorham 6119 6119 Staff (14) J.R. Tillerson 6121 6121 Staff (7) J.C. Eichelberger 6233 D.E. Miller 6300 6301 E. Bonano T.E. Blejwas, Acting 6302 6303 W.D. Weart S.Y. Pickering 6303 F.W. Bingham 6312 Supervisor 6313 L.S. Costin 6313 6315 Supervisor 6316 R.P. Sandoval R.E. Luna, Acting 6320 6341 A.L. Stevens 6341 Staff (6) Sandia WIPP Central Files (100) 6341 6342 D.R. Anderson 6342 P.N. Swift (10) Staff (30) 6342 T.M. Schultheis 6343 Staff (3) 6343 R.C. Lincoln 6345

Staff (9)

6345

